

Legend

 Scale:
 1:50 000

 Date created:
 November 17, 2020

Compiled with CapeFarmMapper



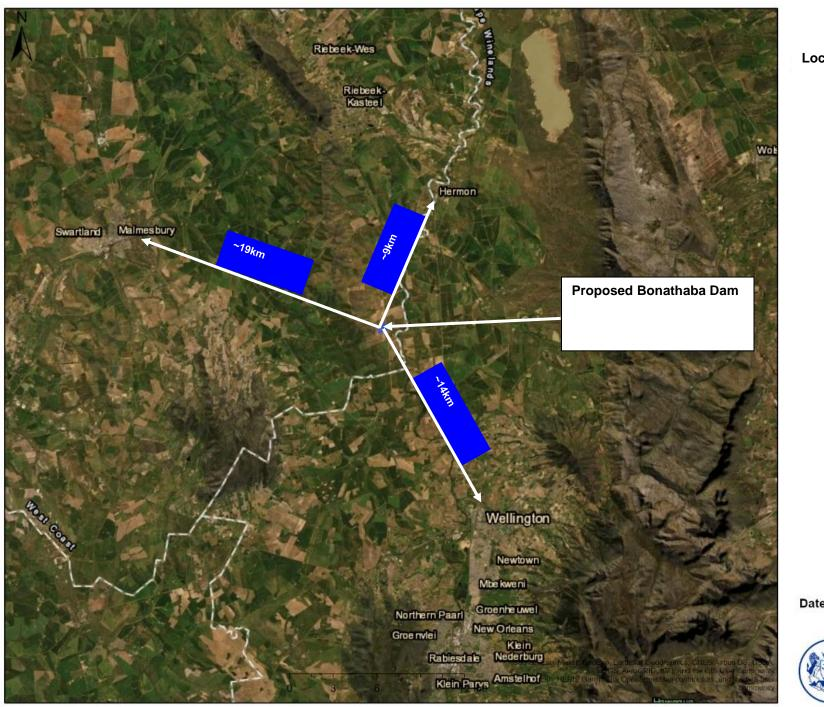


Legend

Scale: 1:25 000 Date created: November 18, 2020

Compiled with CapeFarmMapper





Locality Map

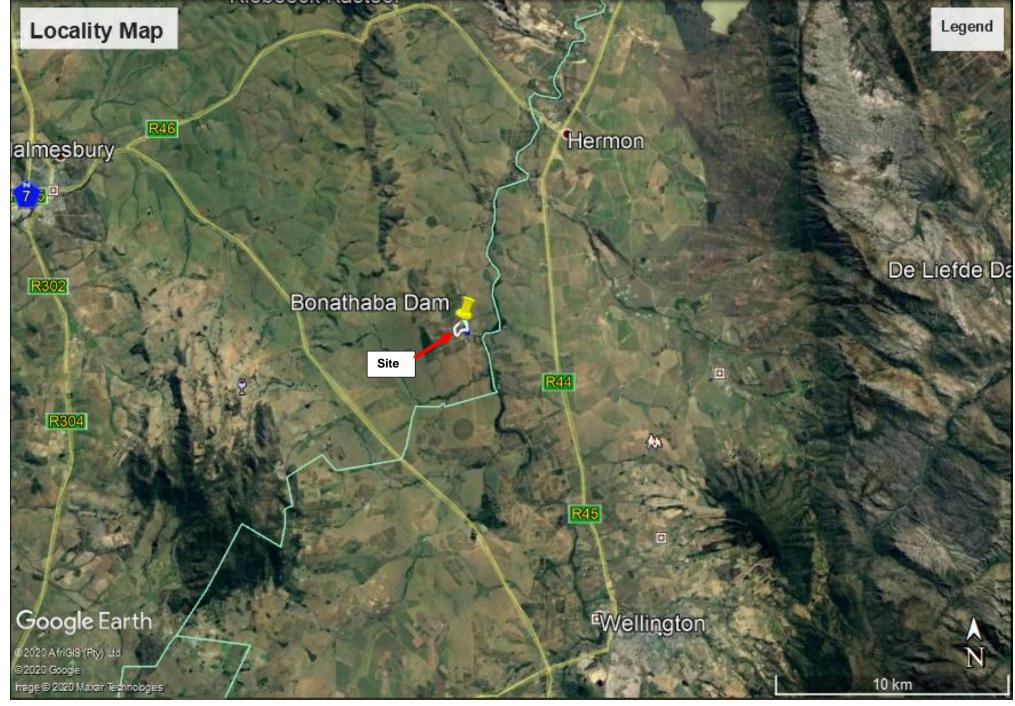
 Scale:
 1:288 895

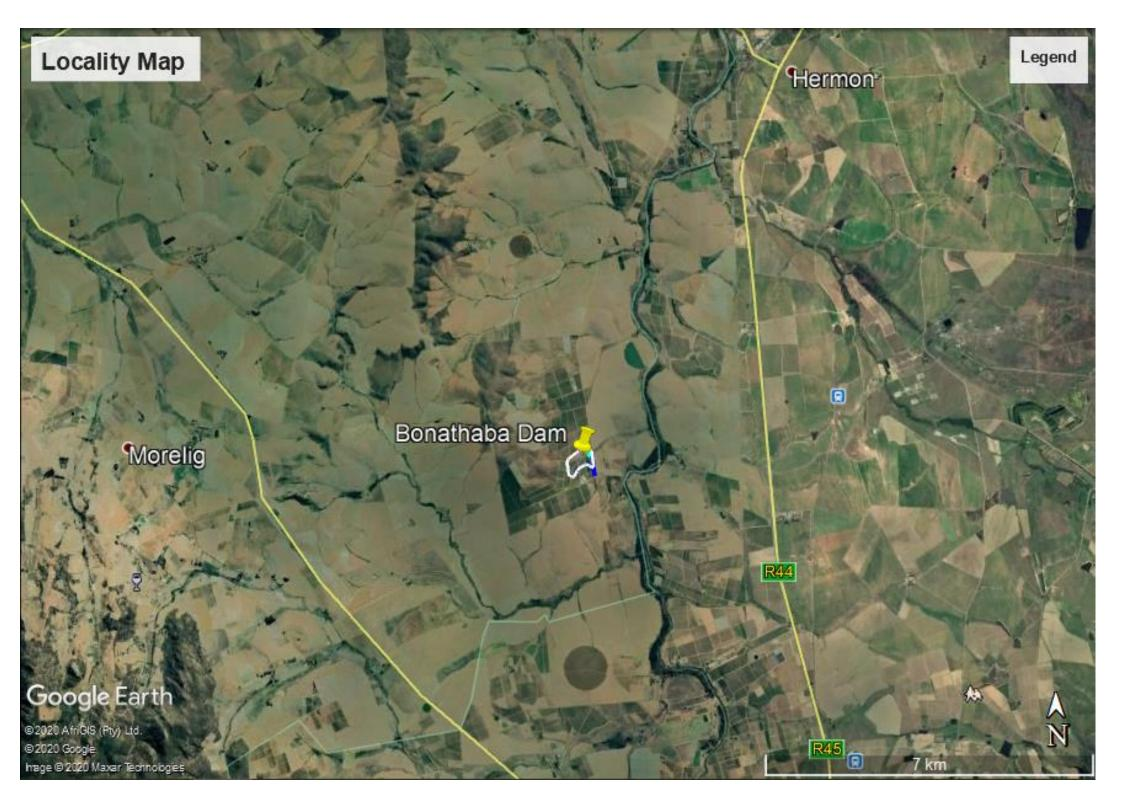
 Date created:
 November 17, 2020

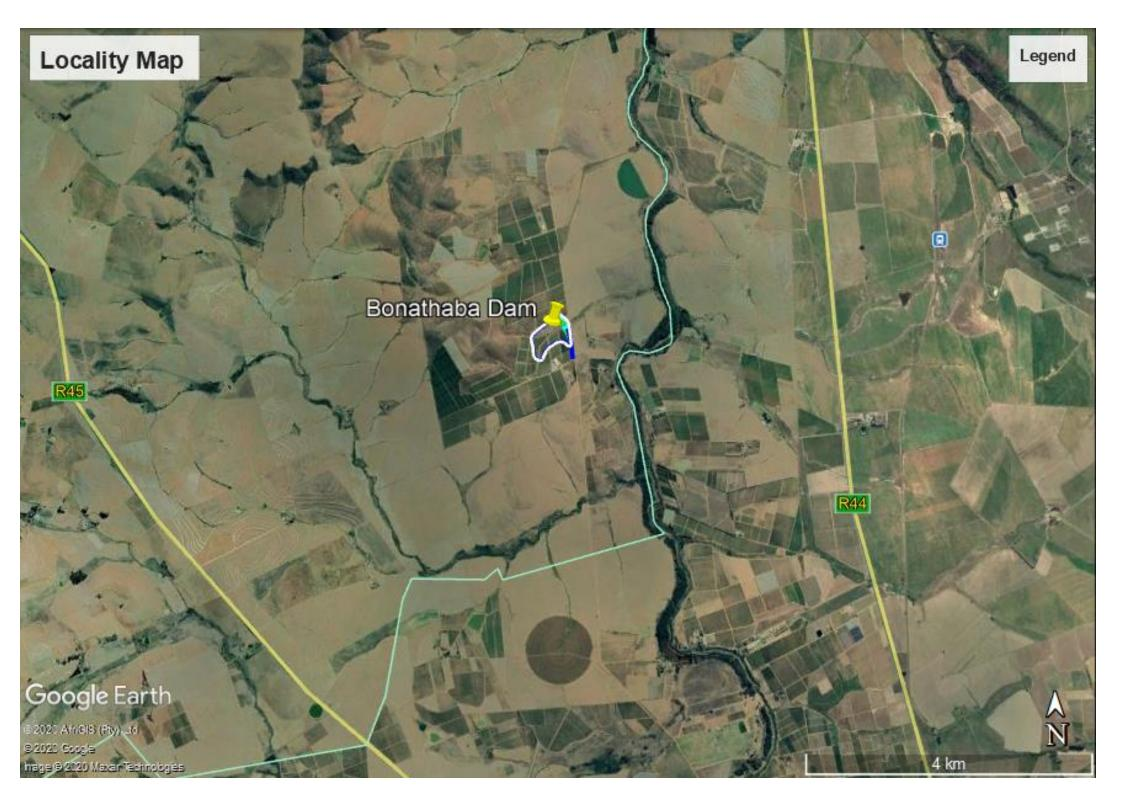
Compiled with CapeFarmMapper

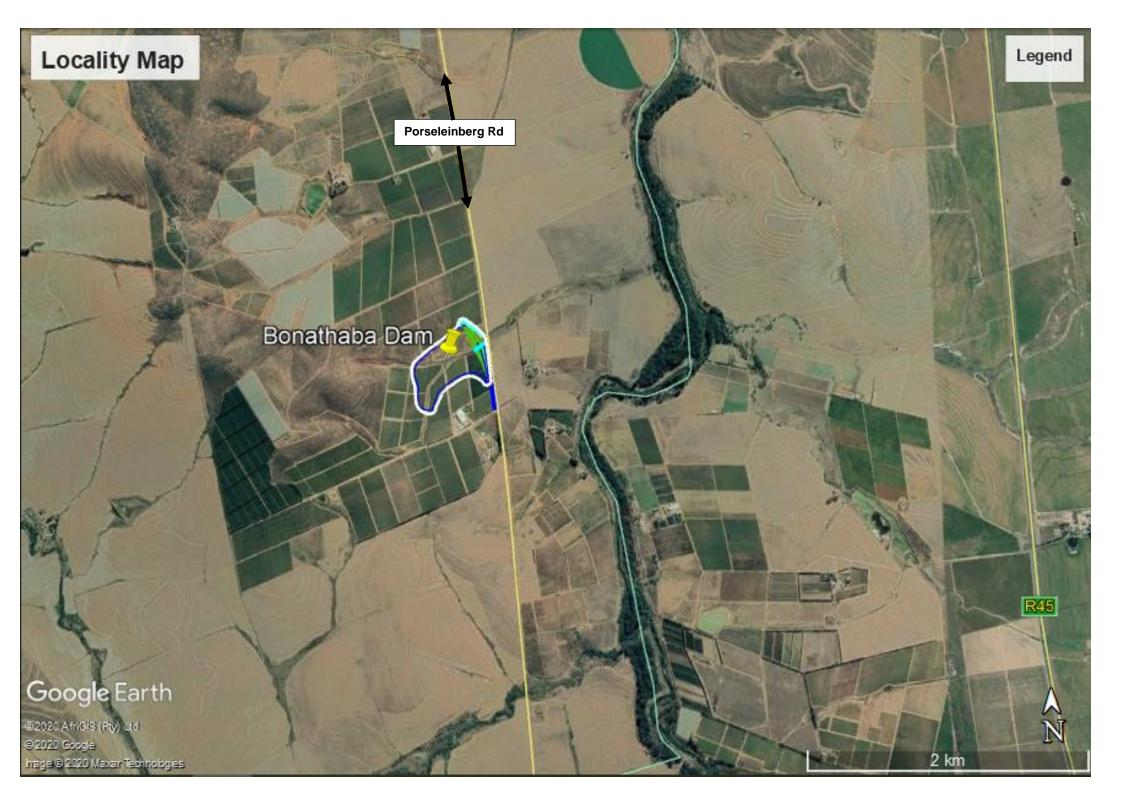
Western Cape Government

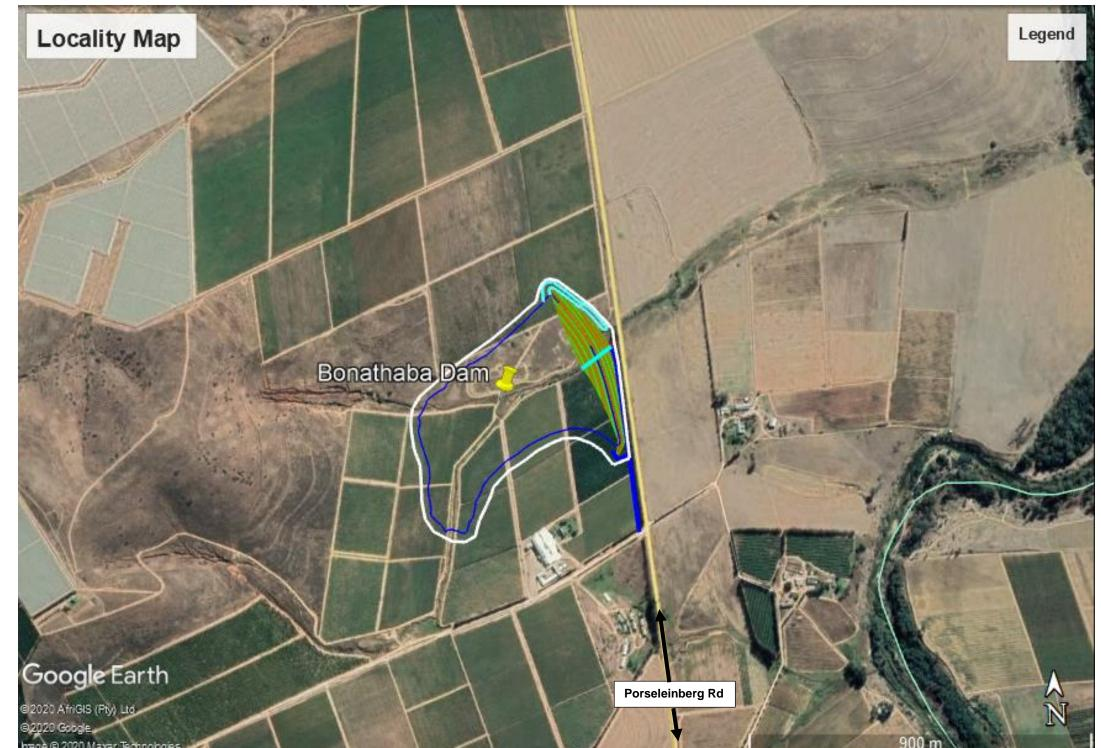
PROPOSED DEVELOPMENT OF AN INSTREAM DAM ON PORTIONS 2 AND 3 OF FARM NO. 1100, BONATHABA, MALMESBURY, WESTERN CAPE











htage @ 2020 Maxar Technologies,

