

PHASE 1 HIA REPORT DEVELOPMENT ERF 4440 KURUMAN NORTHERN CAPE

PROPOSED SUBDIVISION, REZONING, AND DEVELOPMENT OF ERF 4440, KURUMAN, GA-SEGONYANA LOCAL MUNICIPALITY, JOHN TAOLO GAETSEWE DISTRICT MUNICIPALITY, NORTHERN CAPE.

PREPARED FOR: ENVIROAFRICA

PREPARED BY:

HEIDI FIVAZ & JAN ENGELBRECHT
UBIQUE HERITAGE CONSULTANTS

19 MARCH 2020

Web: www.ubiquecrm.com **Mail**: info@ubiquecrm.com **Office:** (+27)0721418860 **Address:** P.O. Box 5022 Weltevredenpark 1715 CSD Supplier Number MAAA0586123

Client: EnviroAfrica CC.

P.O. Box 5367, Helderberg, 7135

Fax: 086 512 0154 / Tel: 021 8511616 /

Email: admin@enviroafrica.co.za

Contact Person: Bernard de Witt

Email: bernard@enviroafrica.co.za

Heritage Consultant: UBIQUE Heritage Consultants

Contact Person: Jan Engelbrecht (archaeologist and lead CRM specialist)

Member of the Association of Southern African Professional

Archaeologists: Member number: 297

Cell: (+27) 0828456276 Email: jan@ubiquecrm.com

Heidi Fivaz (archaeologist)

Member of the Association of Southern African Professional

Archaeologists: Member number: 433

Cell: (+27) 0721418860 Email: heidi@ubiquecrm.com

For this project, Mr Engelbrecht was responsible for the field survey of the development footprint, identification of heritage resources, and recommendations. Ms Fivaz was responsible for research and report compilation.

Declaration of independence:

We, Jan Engelbrecht and Heidi Fivaz, partners of UBIQUE Heritage Consultants, hereby confirm our independence as heritage specialists and declare that:

- we are suitably qualified and accredited to act as independent specialists in this application;
- we do not have any vested interests (either business, financial, personal or other) in the proposed development project other than remuneration for the heritage assessment and heritage management services performed;
- the work was conducted in an objective and ethical manner, in accordance with a professional code of conduct and within the framework of South African heritage legislation.

Date: 2020-03-19

Signed:

J.A.C. Engelbrecht & H. Fivaz UBIQUE Heritage Consultants

Copyright: This report is confidential and intended solely for the use of the individual or entity to whom it is addressed or to whom it was meant to be addressed. It is provided solely for the purposes set out in it and may not, in whole or in part, be used for any other purpose or by a third party, without the author's prior written consent.



EXECUTIVE SUMMARY

Project description

UBIQUE Heritage Consultants were appointed by EnviroAfrica cc as independent heritage specialists in accordance with Section 38 of the NHRA and the National Environmental Management Act 107 of 1998 (NEMA), to conduct a cultural heritage assessment to determine the impact of the proposed development on Erf 4440, Kuruman, Northern Cape, on any sites, features, or objects of cultural heritage significance.

The project involves the Spatial Planning and Land Use Management Act 16 of 2013 (SPLUMA) sub-division and rezoning application for Erf 4440 in Kuruman and the subsequent 1 had development thereof as business premises.

Findings and Impact on Heritage Resources

One isolated incidence of MSA lithic material was recorded across the development footprint. The material includes a retouched flake or point made from Banded Ironstone Formation (BIF). The material was documented as a surface scatter, with no archaeological context. The resources will be affected negatively by the proposed development, but due to the low significance of the material, the impact is negligible. An unfenced graveyard is located adjacent, to the southeast of the footprint. Construction activities may affect this site negatively, and therefore mitigation is recommended. The proposed project will not lead to detrimental impacts on the palaeontological resources of the area.

Recommendations

Based on the assessment of the potential impact of the development on the identified heritage, the following recommendations are made, taking into consideration any existing or potential sustainable social and economic benefits:

- No significant heritage sites or features were identified within the surveyed sections of Erf 4440, Kuruman. The Middle Stone Age cultural material identified is not conservation worthy. No further mitigation is recommended with regards to these resources. Therefore, from a heritage point of view, we recommend that the proposed development can continue.
- 2. The graveyard site (KUR_4440/02) is situated close to the proposed development footprint. The site is graded as IIIB and is of High Local Significance. It is recommended that the graves be fenced off with the inclusion of a 50m buffer/safety zone. We recommend the appointment of an on-site heritage officer during the construction phase, to monitor the safety of the graves.



- 3. Should it be impossible to avoid the graveyard site during the activities, mitigation in the form of grave relocation could be undertaken. This is, however, a lengthy and costly process. Grave relocation specialists should be employed to manage the liaison process with the communities and individuals who by tradition or familial association might have an interest in these graves or burial ground; as well as manage the permit acquisition from the SAHRA Burial Grounds and Graves (BGG) Unit and the arrangements for the exhumation and re-interment of the contents of the graves, at the cost of the applicant and in accordance with any regulations made by the responsible heritage resources authority.
- 4. The PIA desktop study determined that due to the moderate palaeontological significance of the area, no further palaeontological heritage studies, ground-truthing and/or specialist mitigation are required. It is considered that the development of the proposed development is deemed appropriate and feasible and will not lead to detrimental impacts on the palaeontological resources of the area (Butler 2020).
- 5. Although all possible care has been taken to identify sites of cultural importance during the investigation of study areas, it is always possible that hidden or sub-surface sites could be overlooked during the assessment. If during construction, any evidence of archaeological sites or remains (e.g. remnants of stone-made structures, indigenous ceramics, bones, stone artefacts, ostrich eggshell fragments, charcoal and ash concentrations), fossils or other categories of heritage resources are found during the proposed development, SAHRA APM Unit (Natasha Higgitt/Phillip Hine 021 462 5402) must be alerted as per section 35(3) of the NHRA. If unmarked human burials are uncovered, the SAHRA Burial Grounds and Graves (BGG) Unit (Thingahangwi Tshivhase/Mimi Seetelo 012 320 8490), must be alerted immediately as per section 36(6) of the NHRA. A professional archaeologist or palaeontologist, depending on the nature of the finds, must be contacted as soon as possible to inspect the findings. If the newly discovered heritage resources prove to be of archaeological or palaeontological significance, a Phase 2 rescue operation may be required subject to permits issued by SAHRA. UBIQUE Heritage Consultants and its personnel will not be held liable for such oversights or costs incurred as a result of such oversights.

Web: www.ubiquecrm.com Mail: info@ubiquecrm.com Office: (+27)721418860

ii

TABLE OF CONTENTS

EX	EC	UTIVE	SUMMARY	
	Pro	oject de	escription	
	Fin	ndings a	and Impact on Heritage Resources	
	Re	comme	endations	
TA	BL	E OF FI	GURES	i\
AB	BF	REVIATI	ONS	٠١
GL	.08	SARY.		\
1.	I	INTROE	DUCTION	1
	1.1	L Scor	pe of study	1
	1.2	2 Assu	umptions and limitations	2
2.	-	TERMS	OF REFERENCE	3
	2.1	L. Statu	utory Requirements	3
	4	2.1.1 G	General	3
	4	2.1.2 N	lational Heritage Resources Act 25 of 1999	3
	4	2.1.3 H	Heritage Impact Assessments/Archaeological Impact Assessments	4
	4	2.1.4 D	Definitions of heritage resources	4
	4	2.1.5 N	Management of Graves and Burial Grounds	5
3.	(STUDY	APPROACH AND METHODOLOGY	7
	3.1	L Des	ktop study	7
		3.1.1	Literature review	7
	3.2	2 Field	d study	7
		3.2.1	Systematic survey	7
		3.2.2	Recording significant areas	8
		3.2.3	Determining significance	8
		3.2.4	Assessment of development impacts	S
	3.3	3 Oral	history	11
	3.4	1 Rep	ort	11
4.		PROJEC	CT OVERVIEW	12
	4.1	L Tech	nnical information	12
	4.2	2 Des	cription of the affected environment	15
5.	I	HISTOR	RICAL AND ARCHAEOLOGICAL BACKGROUND	17
	5.1	L Regi	ion	17
	į	5.1.1 S	itone Age	17
	į	5.1.2 H	listorical period	18
	5.2	2 Loca	al	19
	į	5.2.1	Stone Age	20
	ļ	5.2.2	Historical period	20



	5.	2.3 Oral history20	0
6.	ID	ENTIFIED RESOURCES AND HERITAGE ASSESSMENT	1
6	.1	Surveyed area	1
6	.2	Identified heritage resources	2
6	.3	Discussion	3
	6.	3.1 Archaeological features2	3
	6.	3.2 Graves	3
	6.	3.3 Palaeontological resources24	4
7.	AS	SSESSMENT OF THE IMPACT OF THE DEVELOPMENT	5
8.	RE	ECOMMENDATIONS	6
9.	CC	DNCLUSION	7
10.		BIBLIOGRAPHY	8
APF	ΈN	DIX A	
A	ND	AEONTOLOGICAL DESKTOP ASSESSMENT OF THE PROPOSED SUBDIVISION, REZONING DEVELOPMENT OF ERF 4440, KURUMAN, GA-SEGONYANA LM, KURUMAN RD, NORTHERI	
TA	BLI	E OF FIGURES	
Nor Figu WG Figu Sat	the Ire S27 Ire ellit	1 Erf 4440, Ga-Segonyana Local Municipality, John Taolo Gaetsewe District Municipality, rn Cape. Map source https://csg.esri-southafrica.com	3 0 4 4
Figu Figu Figu	are are are are	4 Views of the affected development area	6 1 2 3



ABBREVIATIONS

AIA: Archaeological Impact Assessment

ASAPA: Association of South African Professional Archaeologists

BIA: Basic Impact Assessment
CRM: Cultural Resource Management
ECO: Environmental Control Officer

EIA: Environmental Impact Assessment*

EIA: Early Iron Age*

EMP: Environmental Management Plan

ESA: Earlier Stone Age

GPS: Global Positioning System
HIA: Heritage Impact Assessment

LIA: Late Iron Age
LSA: Later Stone Age

MEC: Member of the Executive Council

MIA: Middle Iron Age

MPRDA: Mineral and Petroleum Resources Development Act

MSA: Middle Stone Age

NEMA: National Environmental Management Act

NHRA: National Heritage Resources Act

OWC: Orange River Wine Cellars

PRHA: Provincial Heritage Resource Agency
SADC: Southern African Development Community
SAHRA: South African Heritage Resources Agency

GLOSSARY

Archaeological:

- material remains resulting from human activity which are in a state of disuse and are in or on land and are older than 100 years, including artefacts, human and hominid remains and artificial features and structures:
- rock art, being any form of painting, engraving or other graphic representation on a fixed rock surface or loose rock or stone, which was executed by human agency and is older than 100 years (as defined and protected by the National Heritage Resources Act (NHRA) (Act No. 25 of 1999) including any area within 10 m of such representation;
- wrecks, being any vessel or aircraft, or any part thereof, which were wrecked in South Africa, whether on land, in the internal waters, the territorial waters or in the culture zone of the Republic, as defined respectively in sections 3, 4 and 6 of the Maritime Zones Act, 1994 (Act No. 15 of 1994), and any cargo, debris or artefacts found or associated therewith, which is older than 60 years or which SAHRA considers to be worthy of conservation;
- features, structures and artefacts associated with military history, which are older than 75 years and the sites on which they are found.



^{*}Although EIA refers to both Environmental Impact Assessment and the Early Iron Age both are internationally accepted abbreviations it must be read and interpreted in the context it is used.

Stone Age: The first and longest part of human history is the Stone Age, which began

with the appearance of early humans between 3-2 million years ago. Stone Age people were hunters, gatherers and scavengers who did not live in permanently settled communities. Their stone tools preserve well and are

found in most places in South Africa and elsewhere.

Earlier Stone Age: >2 000 000 - >200 000 years ago Middle Stone Age: <300 000 - >20 000 years ago Later Stone Age: <40 000 - until the historical period

Iron Age: (Early Farming Communities). Period covering the last 1800 years, when

immigrant African farmer groups brought a new way of life to southern Africa. They established settled villages, cultivated domestic crops such as sorghum, millet and beans, and herded cattle as well as sheep and goats. As they produced their own iron tools, archaeologists call this the Iron Age.

Early Iron Age: AD 200 - AD 900 Middle Iron Age: AD 900 - AD 1300 Later Iron Age: AD 1300 - AD 1850

Historic: Period of arrival of white settlers and colonial contact.

AD 1500 to 1950

Historic building: Structures 60 years and older.

Fossil: Mineralised bones of animals, shellfish, plants and marine animals. A trace

fossil is the track or footprint of a fossil animal that is preserved in stone or

consolidated sediment.

Heritage: That which is inherited and forms part of the National Estate (historic

places, objects, fossils as defined by the National Heritage Resources Act

25 of 1999).

Heritage resources: These mean any place or object of cultural significance, tangible or

intangible.

Holocene: The most recent geological period that commenced 10 000 years ago.

Palaeontology: Any fossilised remains or fossil trace of animals or plants which lived in the

geological past, other than fossil fuels or fossiliferous rock intended for industrial use, and any site that contains such fossilised remains or traces

Cumulative impacts: "Cumulative Impact", in relation to an activity, means the past, current and

reasonably foreseeable future impact of an activity, considered together with the impact of activities associated with that activity that may not be significant, but may become significant when added to existing and reasonably foreseeable impacts eventuating from similar or diverse

activities.

Mitigation: Anticipating and preventing negative impacts and risks, then to minimise

them, rehabilitate or repair impacts to the extent feasible.

A 'place': a site, area or region;



- a building or other structure which may include equipment, furniture, fittings and articles associated with or connected with such building or other structure;
- a group of buildings or other structures which may include equipment, furniture, fittings and articles associated with or connected with such group of buildings or other structures;
- an open space, including a public square, street or park; and
- in relation to the management of a place, includes the immediate surroundings of a place.

'Public monuments and memorials': mean all monuments and memorials-

- erected on land belonging to any branch of central, provincial or local government, or on land belonging to any organisation funded by or established in terms of the legislation of such a branch of government; or
- which were paid for by public subscription, government funds, or a publicspirited or military organisation, and are on land belonging to any private individual;

'Structures':

any building, works, device or other facility made by people and which are fixed to land, and include any fixtures, fittings and equipment associated therewith.



1. INTRODUCTION

1.1 Scope of study

The project involves the Spatial Planning and Land Use Management Act 16 of 2013 (SPLUMA) sub-division and rezoning application and development of Erf 4440, Kuruman, Ga-Segonyana Local Municipality, John Taolo Gaetsewe District Municipality, Northern Cape. UBIQUE Heritage Consultants were appointed by EnviroAfrica cc as independent heritage specialists in accordance with the National Environmental Management Act 107 of 1998 (NEMA), and in compliance with Section 38 of the National Heritage Resources Act 25 of 1999 (NHRA), to conduct a cultural heritage assessment (AIA/HIA) of the development area.

The assessment aims to identify and report any heritage resources that may fall within the development footprint; to determine the impact of the proposed development on any sites, features, or objects of cultural heritage significance; to assess the significance of any identified resources; and to assist the developer in managing the documented heritage resources in an accountable manner, within the framework provided by the National Heritage Resources Act (Act 25 of 1999) (NHRA).

South Africa's heritage resources are both rich and widely diverse, encompassing sites from all periods of human history. Resources may be tangible, such as buildings and archaeological artefacts, or intangible, such as landscapes and living heritage. Their significance is based upon their aesthetic, architectural, historical, scientific, social, spiritual, linguistic, economic or technological values; their representation of a time or group; their rarity; and their sphere of influence.

The integrity and significance of heritage resources can be jeopardised by natural (e.g. erosion) and human (e.g. development) activities. In the case of human activities, a range of legislation exists to ensure the timeous and accurate identification and effective management of heritage resources for present and future generations.

The result of this investigation is presented within this heritage impact assessment report. It comprises the recording of heritage resources present/ absent and offers recommendations for the management of these resources within the context of the proposed development.

Depending on SAHRA's acceptance of this report, the developer will receive permission to proceed with the proposed development, taking into account any proposed mitigation measures.



1.2 Assumptions and limitations

It is assumed that the description of the proposed project, as provided by the client, is accurate. Furthermore, it is assumed that the public consultation process undertaken as part of the Environmental Impact Assessment (EIA) is comprehensive and does not have to be repeated as part of the heritage impact assessment.

The significance of the sites, structures and artefacts is determined by means of their historical, social, aesthetic, technological and scientific value in relation to their uniqueness, condition of preservation and research potential. The various aspects are not mutually exclusive, and the evaluation of any site is done with reference to any number of these aspects. Cultural significance is site-specific and relates to the content and context of the site.

All possible care has been taken during the comprehensive field survey and intensive desktop study to identify sites of cultural importance within the development areas. However, it is essential to note that some heritage sites may have been missed due to their subterranean nature, or due to dense vegetation cover. No subsurface investigation (i.e. excavations or sampling) were undertaken since a permit from SAHRA is required for such activities. Therefore, should any heritage features and/or objects such as architectural features, stone tool scatters, artefacts, human remains, or fossils be uncovered or observed during construction, operations must be stopped, and a qualified archaeologist contacted for an assessment of the find. Observed or located heritage features and/or objects may not be disturbed or removed in any way until such time that the heritage specialist has been able to assess the significance of the site (or material) in question.



2. TERMS OF REFERENCE

An HIA/ AIA must address the following key aspects:

- the identification and mapping of all heritage resources in the area affected;
- an assessment of the significance of such resources in terms of heritage assessment criteria set out in regulations;
- an assessment of the impact of the development on heritage resources;
- an evaluation of the impact of the development on heritage resources relative to the sustainable social and economic benefits to be derived from the development;
- if heritage resources will be adversely affected by the proposed development, the consideration of alternatives; and
- plans for mitigation of any adverse effects during and after completion of the proposed development.

In addition, the HIA/AIA should comply with the requirements of NEMA, including providing the assumptions and limitations associated with the study; the details, qualifications and expertise of the person who prepared the report; and a statement of competency.

2.1. Statutory Requirements

2.1.1 General

The Constitution of the Republic of South Africa Act 108 of 1996 is the source of all legislation. Within the Constitution the Bill of Rights is fundamental, with the principle that the environment should be protected for present and future generations by preventing pollution, promoting conservation and practising ecologically sustainable development. With regard to spatial planning and related legislation at national and provincial levels the following legislation may be relevant:

- Physical Planning Act 125 of 1991
- Municipal Structures Act 117 of 1998
- Municipal Systems Act 32 of 2000
- Development Facilitation Act 67 of 1995 (DFA)

The identification, evaluation and management of heritage resources in South Africa are required and governed by the following legislation:

- National Environmental Management Act 107 of 1998 (NEMA)
- KwaZulu-Natal Heritage Act 4 of 2008 (KZNHA)
- National Heritage Resources Act 25 of 1999 (NHRA)
- Minerals and Petroleum Resources Development Act 28 of 2002 (MPRDA)

2.1.2 National Heritage Resources Act 25 of 1999

The NHRA established the South African Heritage Resources Agency (SAHRA) together with its Council to fulfil the following functions:

- coordinate and promote the management of heritage resources at national level;
- set norms and maintain essential national standards for the management of heritage resources in the Republic and to protect heritage resources of national significance;
- control the export of nationally significant heritage objects and the import into the Republic of cultural property illegally exported from foreign countries;



- enable the provinces to establish heritage authorities which must adopt powers to protect and manage certain categories of heritage resources; and
- provide for the protection and management of conservation-worthy places and areas by local authorities.

2.1.3 Heritage Impact Assessments/Archaeological Impact Assessments

Section 38(1) of the NHRA of 1999 requires the responsible heritage resources authority to notify the person who intends to undertake a development that fulfils the following criteria to submit an impact assessment report if there is reason to believe that heritage resources will be affected by such event:

- the construction of a road, wall, power line, pipeline, canal or other similar form of linear development or barrier exceeding 300m in length;
- the construction of a bridge or similar structure exceeding 50m in length;
- any development or other activity that will change the character of a site
 - o exceeding 5000m² in extent; or
 - o involving three or more existing erven or subdivisions thereof; or
 - o involving three or more erven or divisions thereof which have been consolidated within the past five years; or
 - the costs of which will exceed a sum set in terms of regulations by SAHRA or a provincial heritage resources authority;
- the rezoning of a site exceeding 10 000m² in extent; or
- any other category of development provided for in regulations by SAHRA or a provincial heritage resources authority.

2.1.4 Definitions of heritage resources

The NHRA defines a heritage resource as any place or object of cultural significance, i.e. of aesthetic, architectural, historical, scientific, social, spiritual, linguistic or technological value or significance. These include, but are not limited to, the following wide range of places and objects:

- living heritage as defined in the National Heritage Council Act No 11 of 1999 (cultural tradition; oral history; performance; ritual; popular memory; skills and techniques; indigenous knowledge systems; and the holistic approach to nature, society and social relationships);
- Ecofacts (non-artefactual organic or environmental remains that may reveal aspects of past human activity; definition used in KwaZulu-Natal Heritage Act 2008);
- places, buildings, structures and equipment;
- places to which oral traditions are attached or which are associated with living heritage;
- historical settlements and townscapes;
- landscapes and natural features;
- geological sites of scientific or cultural importance;
- archaeological and palaeontological sites;
- graves and burial grounds;
- public monuments and memorials;
- sites of significance relating to the history of slavery in South Africa;
- movable objects, but excluding any object made by a living person; and
- battlefields.

Furthermore, a place or object is to be considered part of the national estate if it has cultural significance or other special value because of—



- its importance in the community, or pattern of South Africa's history;
- its possession of uncommon, rare or endangered aspects of South Africa's natural or cultural heritage;
- its potential to yield information that will contribute to an understanding of South Africa's natural or cultural heritage;
- its importance in demonstrating the principal characteristics of a particular class of South Africa's natural or cultural places or objects;
- its importance in exhibiting particular aesthetic characteristics valued by a community or cultural group;
- its importance in demonstrating a high degree of creative or technical achievement at a particular period;
- its strong or special association with a particular community or cultural group for social, cultural or spiritual reasons; and
- its strong or special association with the life or work of a person, group or organisation of importance in the history of South Africa.

2.1.5 Management of Graves and Burial Grounds

- Graves younger than 60 years are protected in terms of Section 2(1) of the Removal of Graves and Dead Bodies Ordinance 7 of 1925 as well as the Human Tissues Act 65 of 1983.
- Authority are protected in terms of Section 36 of the NHRA as well as the Human Tissues Act of 1983. Accordingly, such graves are the jurisdiction of SAHRA. The procedure for Consultation Regarding Burial Grounds and Graves (Section 36(5) of NHRA) is applicable to graves older than 60 years that are situated outside a formal cemetery administrated by a local authority. Graves in the category located inside a formal cemetery administrated by a local authority will also require the same authorisation as set out for graves younger than 60 years over and above SAHRA authorisation.

The protocol for the management of graves older than 60 years situated outside a formal cemetery administered by a local authority is detailed in Section 36 of the NHRA:

- (3) (a) No person may, without a permit issued by SAHRA or a provincial heritage resources authority—
 - (a) destroy, damage, alter, exhume or remove from its original position or otherwise disturb the grave of a victim of conflict, or any burial ground or part thereof which contains such graves:
 - (b) destroy, damage, alter, exhume, remove from its original position or otherwise disturb any grave or burial ground older than 60 years which is situated outside a formal cemetery administered by a local authority; or
 - (c) bring onto or use at a burial ground or grave referred to in paragraph (a) or (b) any excavation equipment, or any equipment which assists in the detection or recovery of metals.
- (4) SAHRA or a provincial heritage resources authority may not issue a permit for the destruction or damage of any burial ground or grave referred to in subsection (3)(a) unless it is satisfied that the applicant has made satisfactory arrangements for the exhumation and re-interment of the contents of such graves, at the cost of the applicant and in accordance with any regulations made by the responsible heritage resources authority.
- (5) SAHRA or a provincial heritage resources authority may not issue a permit for any activity under subsection (3)(b) unless it is satisfied that the applicant has, in accordance with regulations made by the responsible heritage resources authority—
 - (a) made a concerted effort to contact and consult communities and individuals who by tradition have an interest in such grave or burial ground; and



- (b) reached agreements with such communities and individuals regarding the future of such grave or burial ground.
- (6) Subject to the provision of any other law, any person who in the course of development or any other activity discovers the location of a grave, the existence of which was previously unknown, must immediately cease such activity and report the discovery to the responsible heritage resources authority which must, in co-operation with the South African Police Service and in accordance with regulations of the responsible heritage resources authority—
 - (a) carry out an investigation for the purpose of obtaining information on whether or not such grave is protected in terms of this Act or is of significance to any community; and
 - (b) if such grave is protected or is of significance, assist any person who or community which is a direct descendant to make arrangements for the exhumation and re-interment of the contents of such grave or, in the absence of such person or community, make any such arrangements as it deems fit.



3. STUDY APPROACH AND METHODOLOGY

3.1 Desktop study

The first step in the methodology was to conduct a desktop study of the heritage background of the area and the site of the proposed development. This entailed the scoping and scanning of historical texts/records as well as previous heritage studies and research around the study area.

By incorporating data from previous CRM reports done in the area and an archival search, the study area is contextualised. The objective of this is to extract data and information on the area in question, looking at archaeological sites, historical sites and graves in the area.

No archaeological site data was available for the project area. A concise account of the archaeology and history of the broader study area was compiled from sources. These are listed in the bibliography.

3.1.1 Literature review

A survey of the literature was undertaken to obtain background information regarding the area. Through researching the SAHRA APM Report Mapping Project records and the SAHRIS online database (http://www.sahra.org.za/sahris), it was determined that several other archaeological or historical studies had been performed within the broader vicinity of the study area. Sources consulted in this regard are indicated in the bibliography.

3.2 Field study

Phase 1 (AIA/HIA) requires the completion of a field study to establish and ensure the following:

3.2.1 Systematic survey

A systematic survey of the proposed project area to locate, identify, record, photograph and describe sites of archaeological, historical or cultural interest, was completed.

UBIQUE Heritage Consultants inspected the proposed development and surrounding areas on the 9th of March 2020 and completed a controlled-exclusive, pre-planned, pedestrian survey. We conducted an inspection of the surface of the ground, wherever the surface was visible. This was done with no substantial attempt to clear brush, sand, deadfall, leaves or other material that may cover the surface and with no effort to look beneath the surface beyond the inspection of rodent burrows, cut banks and other exposures fortuitously observed.

The survey was tracked with a handheld Garmin global positioning unit (Garmin eTrex 10).



3.2.2 Recording significant areas

GPS points of identified significant areas were recorded with a handheld Garmin global positioning unit (Garmin eTrex 10). Photographs were taken with a Canon Ixus 190 20-megapixel camera. Detailed field notes were taken to describe observations. The layout of the area and plotted GPS points, tracks and coordinates, were transferred to Google Earth and QGIS and maps were created.

3.2.3 Determining significance

Levels of significance of the various types of heritage resources observed and recorded in the project area will be determined to the following criteria:

Cultural significance:

- Low A cultural object being found out of context, not being part of a site or

without any related feature/structure in its surroundings.

- Medium Any site, structure or feature being regarded less important due to several

factors, such as date and frequency. Likewise, any important

object found out of context.

- High Any site, structure or feature regarded as important because of its age

or uniqueness. Graves are always categorised as of a high importance.

Likewise, any important object found within a specific context.

Heritage significance:

- Grade I Heritage resources with exceptional qualities to the extent that they are

of national significance

- Grade II Heritage resources with qualities giving it provincial or regional

importance although it may form part of the national estate

- Grade III Other heritage resources of local importance and therefore worthy of

Conservation

Field ratings:

i. National Grade I significance should be managed as part of the national

estate

ii. Provincial Grade II significance should be managed as part of the provincial

estate

iii. Local Grade IIIA should be included in the heritage register and not be

mitigated (high significance)

iv. Local Grade IIIB should be included in the heritage register and may be

mitigated (high/ medium significance)



v. General protection A (IV A) site should be mitigated before destruction (high/ medium

significance)

vi. General protection B (IV B) site should be recorded before destruction (medium

significance)

vii. General protection C (IV C) phase 1 is seen as sufficient recording and it may be

demolished (low significance)

Heritage value, statement of significance:

a. its importance in the community, or pattern of South Africa's history;

- b. its possession of uncommon, rare or endangered aspects of South Africa's natural or cultural heritage;
- c. its potential to yield information that will contribute to an understanding of South Africa's natural or cultural heritage;
- d. its importance in demonstrating the principal characteristics of a particular class of South Africa's natural or cultural places or objects;
- e. its importance in exhibiting particular aesthetic characteristics valued by a community or cultural group;
- f. its importance in demonstrating a high degree of creative or technical achievement at a particular period;
- g. its strong or special association with a particular community or cultural group for social, cultural or spiritual reasons;
- h. its strong or special association with the life or work of a person, group or organisation of importance in the history of South Africa; and
- i. sites of significance relating to the history of slavery in South Africa.

3.2.4 Assessment of development impacts

A heritage resource impact may be defined broadly as the net change, either beneficial or adverse, between the integrity of a heritage site with and without the proposed development. Beneficial impacts occur wherever a proposed development actively protects, preserves or enhances a heritage resource, by minimising natural site erosion or facilitating non-destructive public use, for example. More commonly, development impacts are of an adverse nature and can include:

- destruction or alteration of all or part of a heritage site;
- isolation of a site from its natural setting; and / or
- introduction of physical, chemical or visual elements that are out of character with the heritage resource and its setting.

Beneficial and adverse impacts can be direct or indirect, as well as cumulative, as implied by the examples. Although indirect impacts may be more difficult to foresee, assess and quantify, they must form part of the assessment process. The following assessment criteria have been used to



assess the impacts of the proposed development on possible identified heritage resources:

Criteria	Rating Scales	Notes			
Nature	Positive Negative Neutral	An evaluation of the type of effect the construction operation and management of the proposed development would have on the heritage resource.			
	Low	Site-specific, affects only the development footprint.			
Extent	Medium	Local (limited to the site and its immediate surroundings, including the surrounding towns and settlements within a 10 km radius);			
	High	Regional (beyond a 10 km radius) to national.			
	Low	0-4 years (i.e. duration of construction phase).			
Duration	Medium	5-10 years.			
	High	More than 10 years to permanent.			
	Low	Where the impact affects the heritage resource in such a way that its significance and value are minimally affected.			
Intensity	Medium	Where the heritage resource is altered, and its significance and value are measurably reduced.			
	High	Where the heritage resource is altered or destroyed to the extent that its significance and value cease to exist.			
	Low	No irreplaceable resources will be impacted.			
Potential for impact on irreplaceable	Medium	Resources that will be impacted can be replaced, with effort.			
resources	High	There is no potential for replacing a particular vulnerable resource that will be impacted.			
		A combination of any of the following:			
	Low	- Intensity, duration, extent and impact on irreplaceable resources are all rated low.			
Consequence,		- Intensity is low and up to two of the other criteria are rated medium.			
(a combination of extent, duration, intensity, and the		- Intensity is medium and all three other criteria are rated low.			
potential for impact on irreplaceable resources).	Medium	Intensity is medium and at least two of the other criteria are rated medium.			
	Hidh	Intensity and impact on irreplaceable resources are rated high, with any combination of extent and duration.			
	High	Intensity is rated high, with all the other criteria being rated medium or higher.			



Criteria	Rating Scales	Notes				
Probability (the	Low	It is highly unlikely or less than 50 % likely that an impact will occur.				
likelihood of the	Medium	It is between 50 and 70 % certain that the impact will occur.				
impact occurring)	High	It is more than 75 % certain that the impact will occur, or it is definite that the impact will occur.				
		Low consequence and low probability.				
	Low	Low consequence and medium probability.				
		Low consequence and high probability.				
Significance	Medium	Medium consequence and low probability.				
(all impacts including potential		Medium consequence and medium probability.				
cumulative impacts)		Medium consequence and high probability.				
impacts)		High consequence and low probability.				
		High consequence and medium probability.				
	High	High consequence and high probability.				

3.3 Oral history

Where possible, people from local communities would be interviewed to obtain information relating to the surveyed area.

3.4 Report

The results of the desktop research and field survey are compiled in this report. The identified heritage resources and anticipated and cumulative impacts that the development of the proposed project may have on the identified heritage resources will be presented objectively. Alternatives, should any significant sites be impacted adversely by the proposed project, are offered. All effort will be made to ensure that all studies, assessments and results comply with the relevant legislation and the code of ethics and guidelines of the Association of South African Professional Archaeologists (ASAPA). The report aims to assist the developer in managing the documented heritage resources in a responsible manner, and to protect, preserve, and develop them within the framework provided by the National Heritage Resources Act of 1999 (Act 25 of 1999).



4. PROJECT OVERVIEW

UBIQUE Heritage Consultants were appointed by EnviroAfrica cc as independent heritage specialists in accordance with Section 38 of the NHRA and the National Environmental Management Act 107 of 1998 (NEMA), to conduct a cultural heritage assessment to determine the impact of the proposed development of Erf 4440 in Kuruman on any sites, features, or objects of cultural heritage significance.

The landowner intends to obtain the necessary land use rights that will enable the separate transportation of the relevant 1 ha section, as well as the development thereof as business premises. To this end, the site will need to be subdivided and rezoned, and the needed SPLUMA application will need to be compiled and submitted along with all relevant supporting documentation. The following zoning will apply:

Business Zone I

<u>Business Premises</u> - a site and/or building or part thereof used or intended to be used as, or intended to be used as shops and/or offices and it includes hotels, licensed hotels, bottle stores, taverns, restaurants, dry-cleaners, undertakers, financial institutions, professional offices, places of assembly, doctors= consulting rooms, stock or product exchanges, put-put course, flats above ground floor and buildings for similar uses. However, it excludes places of entertainment, a casino, adult entertainment, institutional buildings, public garages, service stations, repairing or related replacing functions, industrial buildings, offensive industry or any large wholesale business.

Authority Zone II

<u>Government Use</u> - a building or site for government use of which the extent thereof is such that it cannot be classified or defined under other uses in these regulations. It includes uses practised by the State, such as military training centres and installations, telecommunication facilities, police stations and prisons; or by the Provincial or District authority, such as road stations and road camps or any other parastatals such as Eskom, Telkom, etc.

4.1 Technical information

Project description					
	PPOSED SUBDIVISION, REZONING, AND DEVELOPMENT OF ERF 4440, KURUMAN, SEGONYANA LOCAL MUNICIPALITY, JOHN TAOLO GAETSEWE DISTRICT MUNICIPALITY, RTHERN CAPE.				
	project involves the Spatial Planning and Land Use Management Act 16 of 2013 LUMA) sub-division and rezoning application for Erf 4440 in Kuruman and the sequent 1 ha development thereof as business premises.				
Developer					
Ga-Segonyana Local Munici	pality				
Contact information	Email: omonchusi@ga-segonyana.gov.za				
Development type	Business				
Landowner					
Ga-Segonyana Local Municipality					
Contact information	As above				
Consultants					
Environmental	EnviroAfrica cc.				



Heritage and archaeological UBIQUE Heritage Consultants					
Paleontological Banzai Environmental					
Property details					
Province					
District municipality	John Taolo Gaetsewe				
Local municipality	Ga- Segonyana				
Topo-cadastral map	1:50 000 2723AD				
Farm name	Erf 4440				
Closest town	Kuruman				
GPS Co-ordinates	27° 27′ 13.8" South 23° 26′ 14.4" East				
Property size	2ha				
Development footprint size	1ha				
Land use					
Previous	None/Vacant land				
Current	None/Vacant land				
Rezoning required	Yes				
Sub-division of land	Yes				
Development criteria in terms of	Section 38(1) NHRA Yes/No)			
Construction of a road, wall, pow	Construction of a road, wall, power line, pipeline, canal or other linear form of development or barrier No				
exceeding 300m in length.					
Construction of bridge or similar structure exceeding 50m in length.					
Construction exceeding 5000m ² . Yes					
Development involving three or more existing erven or subdivisions.					
Development involving three or more erven or divisions that have been consolidated within the past No					
five years.					
Rezoning of site exceeding 10 000m ² .					
Any other development category, public open space, squares, parks, recreation grounds.					

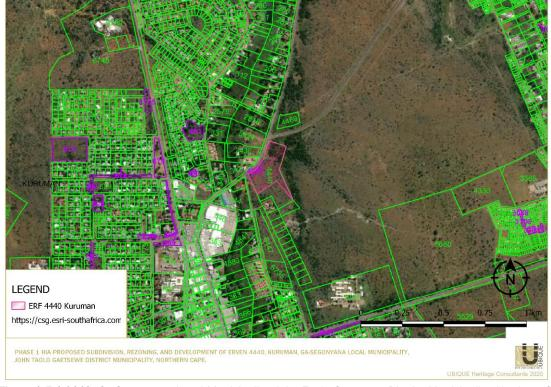


Figure 1 Erf 4440, Ga-Segonyana Local Municipality, John Taolo Gaetsewe District Municipality, Northern Cape. Map source https://csg.esri-southafrica.com



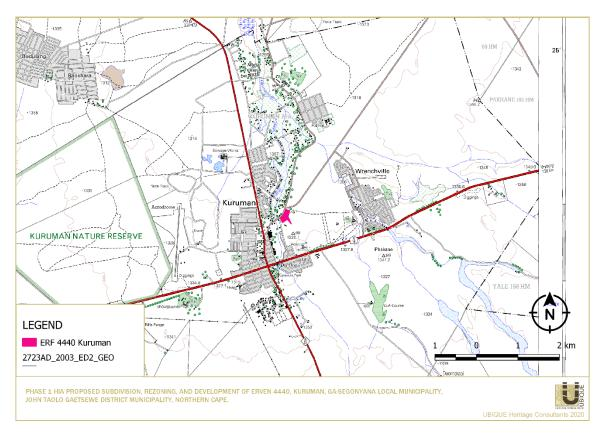


Figure 2 Locality of the development footprint Erf 4440, Kuruman. 1:50 000 Topo-cadastral map WGS2723AD, Chief Surveyor General.



Figure 3 Locality of the development footprint Erf 4440, Kuruman, indicated on Google Earth Satellite imagery.



4.2 Description of the affected environment

The development area falls within the Kuruman Thornveld. It is characterised by flat rocky plains and some sloping hills with very a well-developed, closed shrub layer and well-developed open tree stratum consisting of *Acacia erioloba* (Mucina & Rutherford 2006). Dense vegetation covers most of the terrain, especially in the north-western section of the proposed development footprint. Recorded vegetation include Camel Thorn trees (*Acacia erioloba*), Black Thorn trees (*Acacia mellifera*), Silky Bushman grass (*Stipagrostis uniplumis*), Iron grass (*Aristida diffusa*), Giant three awn grass (*Aristida meridionalis*), Buffalo grass (*Cechrus ciliaris*), Grey sour grass (*Enneapogon cenchroides*), Red top grass (*Melenis repens*), Bur bristle grass (*Setaria verticillata*), Creeping carrot seed grass (*Tragus koelerioides*), Confetti thorn tree (*Gymnosporia senegalensis*), Spiderplant (*Cleome suffriticosa*) and Wild cucumber (*cucmis africanus*). Dolomite outcrops are dominant on the site footprint with some Banded Ironstone Formation outcrops and to a lesser degree, quartzite and quartz.

A dry riverine flowing from west-northwest to east-southeast is located in the northern section of the footprint. This is the only prominent waterway on the development site. Erf 4440 is bounded in the west by Seodin and Cunningham Road, in the east by neighbouring businesses and open field, in the north by Buitekant Street, the riverine and bush, and the southern site boundary is formed by open veld and business premises. Previous disturbances across the site include minimal natural erosion along the riverine, and some evidence of construction machinery movement.













Figure 4 Views of the affected development area.



5. HISTORICAL AND ARCHAEOLOGICAL BACKGROUND

5.1 Region

The Northern Cape is rich in archaeological sites and landscapes that reflect the complex South African heritage from the Stone Age to Colonial history.

5.1.1 Stone Age

The Stone Age is the period in human history when lithic material was mainly used to produce tools (Coertze & Coertze 1996). In South Africa, the Stone Age can be divided into three periods. It is, however, important to note that dates are relative and only provide a broad framework for interpretation. The division of the Stone Age, according to Lombard et al. (2012) is as follows:

Earlier Stone Age: >2 000 000 - >200 000 years ago Middle Stone Age: <300 000 - >20 000 years ago Later Stone Age: <40 000 - until the historical period.

Each of the sub-divisions is formed by a group of industries where the assemblages share attributes or common traditions (Lombard et al. 2012). Prominent sites that exemplify these periods in the Nama-Karoo Biome are Rooidam and Bundu Farm (Earlier Stone Age and Middle Stone Age), and Biesje Poort 2, Bokvasmaak 3, Melkboom 1, Vlermuisgat, and Jagtpan 7 (Later Stone Age) (Lombard et al. 2012).

Within the region, Stone Age sites and complexes have been, and are still being investigated in some detail. This includes, but are not limited to, the landscape near Kathu, where numerous Stone Age sites have been documented and excavated; representing the longest preserved lithostratigraphic and archaeological sequence of human occupation at the pan through the ESA, MSA, and LSA. This includes evidence for 500 000-year-old hafted stone points; ancient specularite working (and mining) on the eastern side of Postmasburg, Doornfontein; and associated Ceramic Later Stone Age material, and also the older transitional ESA/MSA Fauresmith sites at Lyly Feld, Demaneng, Mashwening, King, Rust & Vrede, Paling, Gloucester and Mount Huxley (Beaumont 2004; Beaumont 2013; Beaumont & Morris 1990; Beaumont & Vogel 2006; Morris 2005; Morris & Beaumont 2004; Porat et al. 2010; Thackeray et al. 1983; Walker et al. 2014; Wilkins et al. 2012).

Beaumont et al. (1995) commented that thousands of square kilometres of Bushmanland are covered by low-density lithic scatters. It is therefore not surprising that Stone Age sites and lithic scatters were identified by CRM practitioners between the Garona substation and the Gariep/Orange River in numerous surveys conducted during the recent years. Scatters of MSA material have been recorded close to Griekwastad, Hotazel. Postmasburg and Kenhardt, Pofadder, Marydale, and in the Upington district (Dreyer 2006, 2012, 2014; Pelser & Lombard 2013; PGS Heritage 2009, 2010; Webley 2013). MSA and LSA tools, as well as rock engravings, were also found at Putsonderwater, Beeshoek and Bruce (Morris 2005; Snyman 2000; Van Vollenhoven 2012b; Van Vollenhoven 2014).



Archaeological surveys have shown rocky outcrops and hills, drainage lines, riverbanks and confluences to be prime localities for archaeological finds and specifically Stone Age sites since these areas were utilised for base camps close to water and hunting ranges. If any such features occur in the study area, Stone Age manifestations can be anticipated (Lombard 2011).

5.1.2 Historical period

The historical period within the region coincides with the incursion of white traders, hunters, explorers, and missionaries into the interior of South Africa. Buildings and structures associated with the early missionaries, travellers, and traders such as PJ Truter's and William Somerville (arriving in 1801), Donovan, Burchell and Campbell, James Read (arriving around 1870) William Sanderson, John Ryan and John Ludwig's (De Jong 2010; Snyman 2000) arrival during the 19th century, and the settlement of the first white farmers and towns, are still evident in the Northern Cape. Numerous heritage reports that provide a synthesis of the incursions of travellers, missionaries and the early European settlers have been captured on the SAHRIS database.

San hunter-gatherer groups utilised the landscape for thousands of years, and Khoi herders moved into South Africa with their cattle and sheep approximately 2000 years ago. With the arrival of the Dutch settlers in the Cape in the mid-17th century, clashes between the Europeans and Khoi tribes in the Cape Peninsula resulted in the Goringhaiqua and Goraxouqua migrating north towards the Gariep/Orange River in 1680. These tribes became collectively known as the Korannas, living as small tribal entities in separate areas (Penn 2005).

According to Breutz (1953, 1954), and Van Warmelo (1935), several Batswana tribes, including the different Thlaping and Thlaro sections as well as other smaller groups, take their 18th and 19thcentury roots back to the area around Groblershoop, Olifantshoek, the Langeberg (Majeng) and Korannaberg ranges in the western part of the region. After Britain annexed Bechuanaland in 1885, the land of the indigenous inhabitants was limited to a few reserves. In 1895, British Bechuanaland was incorporated into the Cape Colony. The land inside the reserves remained the property of the Tswana. Land could only be alienated with the consent of the British Secretary of State.

Because of its distance from the Cape Colony, this arid part of South Africa's interior was generally not colonised until relatively recent. According to history, the remote northern reaches of the Cape Colony were home to cattle rushers, gunrunners, river pirates and various manner of outlaws. Distribution of land to colonial farmers only occurred from the 1880s onwards when Government-owned land was surveyed, divided into farms, and transferred to farmers. More permanent large-scale settlement however only started in the late 1920s, and the first farmsteads were possibly built during this period. The region remained sparsely populated until the advent of the 20th century (De Jong 2010, Penn 2005).

The region has been the backdrop to various incidents of conflict. The arrival of large numbers of Great Trek Boers from the Cape Colony to the borders of Bechuanaland and Griqualand West in 1836 caused friction with many Tswana groups and the missionaries of the London Mission Society. The conflict between Boer and Tswana communities escalated in the 1860s and 1870s when the Korana and Griqua communities and the British government became involved. The



Northern Cape was critical in the Anglo-Boer War (1899-1902), and major battles took place within 120 km of Kimberley, including the battle of Magersfontein. Boer guerrilla forces roamed the entire Northern Cape region and skirmishes between Boer and Brits were regular occurrences. Furthermore, many graves in the region tell the story of battles fought during the 1914 Rebellion (Hopkins 1978).

5.2 Local

By the time the first European travellers, missionaries, explorers, hunters and traders arrived in the Ghaap region, it was home to the Thlaping and Thlaro, southern divisions of the Tswana who moved from the north during the early 1600s. The Thlaping moved to Old Dithakong, north-east of Kuruman, around 1800, under the leadership of Molehabangwe (the son of Chief Maswe). Accounts from European visitors like Pieter Jan Truter and Dr William Sommerville to the Tswana capital in 1801, refers to Dithakong as Lattakoo (Nilssen 2018; Pelser 2018; https://www.go-ghaap.com/kuruman).

.

The town of Kuruman has its origins as a London Missionary Society (LMS) mission station. The Kuruman Mission was first established by the London Missionary Society (LMS) in 1816 at Maruping near Kuruman where a town of about 10 000 Batswana resided. Robert Moffat, Scottish missionary and his wife Mary arrived in Kuruman from Scotland in 1820. In 1824, Kgosi Mothibi of the BaThlaping granted the missionaries a long-term lease on a site on the Kuruman River, near the spring or "Eye" of the Kuruman River. Moffat helped build the famous Moffat Church, which was completed in 1838 and is still used for regular church services. The Missionary complex, with its historic printing press, are National Monuments (Nilssen 2018; Pelser 2018; https://www.goghaap.com/kuruman).

The Eye is a natural spring in the heart of the town spouting forth an estimated 20 million litres of crystal-clear water every day, even in the dry season. By 1800, the Eye served as a livestock outpost for the centre of the Thlaping kingdom situated further north-east at Dithakong. The Tswana name for the fountain is *Ga-segonyana* ("small water calabash with bubbling water"), which is now the name of the Local Municipality. The Eye came to be described as "The fountain of Christianity" after the establishment of the mission (Nilssen 2018; Pelser 2018; https://www.go-ghaap.com/kuruman).

During 1885, the Tswana were annexed by the British and the Tswana were forced to live on demarcated reserves. After the failed Tswana revolt in 1895, the British continued to divide the Tswana land up, and grant it to settling colonial farmers. Much of the remainder of the history and human occupation of the area involves livestock farming and the mining of iron ore and manganese (Nilssen 2018; Pelser 2018; https://www.go-ghaap.com/kuruman).

The name "Kuruman" is said to derive from *Kudumane*, who was a San leader living in the area in the late 1700s (Pelser 2018).



A large amount of Heritage Impact Assessments has been conducted in the wider Kuruman area. These include, but are not limited to, studies by ACRM (2019), Dreyer (2005), Halkett (2009), Kaplan (2012), Kusel (2011), Kusel & van der Ryst (2009). Lavin & Wiltshire (2018), Morris (2010), Nilssen (2018), Pelser (2012; 2018), PGS (2011; 2015), Van der Walt (2012), and Webley & Halkett (2008).

5.2.1 Stone Age

Within the larger geographical area, well-known Stone Age sites such as the Wonderwerk Cave in the Kuruman Hills, Tsantsabane, an ancient specularite working site on the eastern side of Postmasburg, Doornfontein, a specularite working site north of Beeshoek and a cluster of important Stone Age sites near Kathu, and rock engraving sites at Beeshoek and Bruce can be found. Finds recorded within the Kuruman Hills include sites associated with Later Stone Age (LSA) artefact assemblages and herder art on the Farms Tierkop and Bramcote southwest of Kuruman during a survey for a proposed iron and manganese ore mine (ACRM 2019; Halkett 2009).

However, minimal traces of stone artefacts have been recorded within the closer vicinity of the development footprint and the townscape. Ephemeral scatters of ESA, MSA, and LSA lithics were recorded by ACRM (2019) during a survey for housing development in Wrenchville. Documented assemblages included a small, burnished Early Stone Age banded ironstone biface, a Middle Stone Age chalcedony flake, and a Later Stone Age banded ironstone/jasperlite flake. Pelser (2012b) recorded two areas with isolated MSA/LSA stone tools in and around the periphery of a dolomite outcrop in the area while surveying Erf 675. Morris (2010) further noted that the lithic scatters are generally of a low-density a possibly a widespread occurrence of "off-site" Stone Age material, while reporting on his inspection of sites directly east of Erf 4440. Webley & Halkett (2008) recorded a scatter of MSA and LSA material on the farm Adam 328. The documented raw material is predominantly Banded Ironstone Formation (BIF).

5.2.2 Historical period

Only a few incidences of historical resources have been recorded within the Kuruman townscape. These include eight old farmsteads with associated structures (PGS 2015), a sparse scatter of late 19th to early 20th-century glass bottle fragments (medicinal bottles and beverage bottles) and tinned food cans (PGS 2011), as well as structures associated with historic asbestos mines in the area (PGS 2015).

5.2.3 Oral history

No interviews with locals were conducted regarding the history of the area.



6. IDENTIFIED RESOURCES AND HERITAGE ASSESSMENT

6.1 Surveyed area

The area surveyed for the impact assessment was dictated by the Google Earth map of the development footprints provided by the client.

The pedestrian survey was conducted in predominantly 30-50 m transects. Areas that have been severely disturbed were surveyed in wider transects or only scoped. The survey extended beyond the development footprints to take into consideration the full impact of the development by investigating probable areas on the landscape adjacent to the development footprints that may contain heritage.

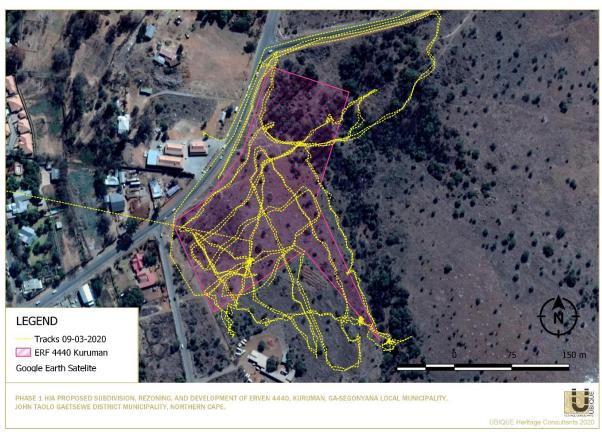


Figure 5 Survey tracks across the development footprint.



6.2 Identified heritage resources

RESOURCES IDENTIFIED ON ERF 4440, KURUMAN (KUR_4440/)

Site Name	Description		Period	Location	Field rating/ Significance
Stone Age					
KUR_4440/01	Type lithic/s Raw material N in m². Context Additional	Retouched flake or possible point BIF 1/100m² Surface scatter. No context. Debris	MSA	27° 27' 14.8" S 23° 26' 21.7" E	Field Rating IV C Low significance
Graves					
KUR_4440/02	Grave markers	Unmarked graves. At least three cemented with cement headstones, but without inscription.	Ca >1878	27° 27' 15.6" S 23° 26' 23.2" E	Field Rating of Local Grade IIIB High/medium significance
	Inscription Graves'	None/ unmarked East/West			Significance
	Orientation Dimensions/ Extent	From infant graves to Adult graves. Total area of graveyard 1-2 ha			



Figure 6 Distribution of identified heritage resources across Erf 4440, Kuruman.



6.3 Discussion

6.3.1 Archaeological features

One isolated occurrence (KUR_4440/01) of a retouched flake or possible point made from BIF (Banded Ironstone Formation) and attributed to the MSA was recorded. The dense vegetation made it quite challenging to locate scatters of Stone Age material. The found lithic material shows various degrees of weathering and are without substantial archaeological context or matrix, and are therefore deemed of minor scientific importance, and not conservation worthy (NCW).

These sites are given a 'General' Protection C (Field Rating IV C). This means these sites have been sufficiently recorded (in Phase 1). It requires no further action.

6.3.2 Graves

Close to the south-eastern point of Erf 4440, a densely overgrown graveyard with graves of various sizes were recorded (KUR_4440/02). The graves are orientated east to west and situated within a 1-2 ha area. The graves are demarcated with local fieldstone cairns and headstones, as well as some cement slabs and headstones. Morris (2010) during a Phase 1 Archaeological Impact Assessment of the neighbouring property, recorded the same burial ground and estimated the number of graves at 100. Due to weathering, and vegetation growth, no inscriptions or markings could be discerned at this time, but Morris (2010) observed inscriptions with both Afrikaans (Coloured) and Tswana names, with an age of at least half a century and up to a century old. Morris (2010) proposed that this could have been the burial ground that served the community that initially dwelt at Gasegonyane (immediately west and east of the Eye before the establishment of the 'New Location' of 1916), or that it was begun to serve the said 'New Location' (1916). The graves are located adjacent to the proposed development footprint, and thus in a high-risk, sensitive location, specifically when construction commences.

These sites are given a 'Local Grade IIIB" rating. This means the graves should be included in the heritage register and may be mitigated (high/ medium significance).





Figure 7 Photographic selection of archaeological material recorded.





 $\textbf{\textit{Figure 8}} \ \ \text{Selection of photographs of the graveyard situated close to Erf 4440, Kuruman.}$

6.3.3 Palaeontological resources

The study area is underlain by the Precambrian carbonate rocks of the Campbell Rand Subgroup (Ghaap Subgroup, Transvaal Supergroup). According to the South African Heritage Resources Information System, the Palaeontological Sensitivity of the Campbell Rand Subgroup is moderate



(Butler 2020). Elize Butler from Banzai Environmental conducted a full paleontological desktop study for this project (see Appendix 1).

7. ASSESSMENT OF THE IMPACT OF THE DEVELOPMENT

Description	Development Impact		Mitigation	Field rating/ Significance			
Archaeological							
An isolated occurrence of MSA lithic material was recorded within Erf 4440.	Nature Extent Duration Intensity Potential of impact on irreplaceable resource Consequence Probability of impact Significance	Neutral Low Low Low Low Low Low Low Low Low	No mitigation required.	Field Rating IV C Low significance			
Graves							
2. An informal graveyard with a minimum extent of 1 ha.	Nature Extent Duration Intensity Potential of impact on irreplaceable resource Consequence Probability of impact Significance	Negative High High High High High High Medium High	Sites should be included in the heritage register and may be mitigated	Field Rating of Local Grade IIIB (high significance)			
Paleontological							
The Palaeontological Sensitivity of the Precambrian carbonate rocks of the Campbell Rand Subgroup (Ghaap Subgroup, Transvaal Supergroup) is moderately significant.	Nature Extent Duration Intensity Potential of impact on irreplaceable resource Consequence Probability of impact Significance	N/A Low High Low Medium High Low Low Low	No mitigation required.	N/A			

The impact of the development will have a negative impact on the identified heritage resources on Erf 4440, Kuruman. The lithic material is without any substantial archaeological context and deemed not conservation worthy. The negative impact is, therefore, negligible. The graveyard KUR_4440/02 is located right adjacent to the development footprint. The graveyard is unfenced and its extent unmapped and might be affected negatively by construction activities. Mitigation is recommended. The palaeontological assessment determined that the development will not lead to detrimental impacts on the palaeontological resources of the area.



8. RECOMMENDATIONS

Based on the assessment of the potential impact of the development on the identified heritage, the following recommendations are made, taking into consideration any existing or potential sustainable social and economic benefits:

- No significant heritage sites or features were identified within the surveyed sections of Erf 4440, Kuruman. The Middle Stone Age cultural material identified is not conservation worthy. No further mitigation is recommended with regards to these resources. Therefore, from a heritage point of view, we recommend that the proposed development can continue.
- 2. The graveyard site (KUR_4440/02) is situated close to the proposed development footprint. The site is graded as IIIB and is of High Local Significance. It is recommended that the graves be fenced off with the inclusion of a 50m buffer/safety zone. We recommend the appointment of an on-site heritage officer during the construction phase, to monitor the safety of the graves.
- 3. Should it be impossible to avoid the graveyard site during the activities, mitigation in the form of grave relocation could be undertaken. This is, however, a lengthy and costly process. Grave relocation specialists should be employed to manage the liaison process with the communities and individuals who by tradition or familial association might have an interest in these graves or burial ground; as well as manage the permit acquisition from the SAHRA Burial Grounds and Graves (BGG) Unit and the arrangements for the exhumation and re-interment of the contents of the graves, at the cost of the applicant and in accordance with any regulations made by the responsible heritage resources authority.
- 4. The PIA desktop study determined that due to the moderate palaeontological significance of the area, no further palaeontological heritage studies, ground-truthing and/or specialist mitigation are required. It is considered that the development of the proposed development is deemed appropriate and feasible and will not lead to detrimental impacts on the palaeontological resources of the area (Butler 2020).
- 5. Although all possible care has been taken to identify sites of cultural importance during the investigation of study areas, it is always possible that hidden or sub-surface sites could be overlooked during the assessment. If during construction, any evidence of archaeological sites or remains (e.g. remnants of stone-made structures, indigenous ceramics, bones, stone artefacts, ostrich eggshell fragments, charcoal and ash concentrations), fossils or other categories of heritage resources are found during the proposed development, SAHRA APM Unit (Natasha Higgitt/Phillip Hine 021 462 5402) must be alerted as per section 35(3) of the NHRA. If unmarked human burials are uncovered, the SAHRA Burial Grounds and Graves (BGG) Unit (Thingahangwi Tshivhase/Mimi Seetelo 012 320 8490), must be alerted immediately as per section 36(6) of the NHRA. A professional archaeologist or palaeontologist, depending on the



nature of the finds, must be contacted as soon as possible to inspect the findings. If the newly discovered heritage resources prove to be of archaeological or palaeontological significance, a Phase 2 rescue operation may be required subject to permits issued by SAHRA. UBIQUE Heritage Consultants and its personnel will not be held liable for such oversights or costs incurred as a result of such oversights.

9. CONCLUSION

This HIA has identified only one occurrence of a heritage resource that will be impacted negatively by the proposed development. The proposed subdivision, rezoning, and development of Erf 4440, Kuruman, Ga-Segonyana Local Municipality, John Taolo Gaetsewe District Municipality, Northern Cape can continue, provided the recommendation stipulated within this report, and the subsequent decision by SAHRA is followed.



10. BIBLIOGRAPHY

- ACRM. 2016a. Archaeological Impact Assessment Proposed industrial development on Erf 755 Olyvenhoutsdrift, near Upington Northern Cape. Unpublished report. Rondebosch.
- ACRM 2016b. Archaeological Impact Assessment Proposed cultivation of vineyards on the Farm Bethesda 238/38 & 335/38 Louisevale, Upington Northern Cape. Unpublished report: Rondebosch.
- Almond, J.E. & Pether, J. 2008. Palaeontological heritage of the Northern Cape. Interim SAHRA technical report, 124 pp. Natura Viva cc: Cape Town.
- Beaumont, P.B. & Morris, D. 1990. Guide to archaeological sites in the Northern Cape. McGregor Museum: Kimberley.
- Beaumont, P.B. 2006a. Phase 1 Heritage Impact Assessment Report on a Planned Residential Development Flanking Dakota Drive in Upington, //Khara Hais Municipality, Northern Cape Province. McGregor Museum: Kimberley.
- Beaumont, P.B. 2006b. Phase 1 Heritage Impact Assessment Report on a Planned Extension of the Louisvaleweg Township, //Khara Hais Municipality, Northern Cape Province. McGregor Museum: Kimberley
- Beaumont, P.B. 2006c. Phase 1 Heritage Impact Assessment Report on a Planned Extension Flanking Rondomstraat, //Khara Hais Municipality, Northern Cape Province. An unpublished report. McGregor Museum: Kimberley.
- Beaumont, P.B. & Vogel, J.C. 2006. On a timescale for the past million years of human history in central South Africa. South African Journal of Science 102: 217-228.
- Beaumont, P.B., Smith, A.B. & Vogel, J.C. 1995. Before the Einiqua: the archaeology of the frontier zone. In Smith, A.B. (Ed.). *Einiqualand: Studies of the Orange River frontier*. University of Cape Town Press: Cape Town.
- Breutz, P.L. 1953. The tribes of the Rustenburg and Pilanesberg districts. Department of Native Affairs, *Ethnological Publications* No.28. Government Printer: Pretoria.
- Breutz, P.L. 1954. The tribes of Marico District. Department of Native Affairs, *Ethnological Publications* No. 30. Government Printer: Pretoria.
- Breutz, P.L. 1963. The tribes of the districts of Kuruman and Postmasburg. Department of Native Affairs, *Ethnological Publications* No. 49. Government Printer: Pretoria.
- Butler, E. 2020. Palaeontological Desktop Assessment Of The Proposed Subdivision, Rezoning And Development Of Erf 4440, Kuruman, Ga-Segonyana Lm, Kuruman Rd, Nc Province. Unpublished report. Banzai Environmental: Bloemfontein.
- Coertze, P.J. & Coertze, R.D. 1996. Verklarende vak woordeboek vir Antropologie en Argeologie. R.D. Coertze: Pretoria.
- Deacon, H.J. & Deacon, J. 1999. *Human Beginnings in South Africa: Uncovering the secrets of the Stone Age.* David *Phillips Publishers: Cape Town.*
- De Jong, R.C. & Van Schalkwyk, J. 2010. Archaeological impact survey report for The Land Use Change On Sections Of The Farm Vaalkoppies 40, Gordonia District, Northern Cape Province. Unpublished report. Cultmatrix: Pretoria.
- Dreyer, J. 2006. First phase archaeological and cultural heritage assessment of the proposed Concentrated Solar Thermal Plant (CSP) at the farms Olyvenhouts Drift, Upington, Bokpoort 390 and Tampansrus 294/295, Groblershoop, Northern Cape. Unpublished EIA report. Bohlweki Consultants: Johannesburg.



Web: www.ubiquecrm.com Mail: info@ubiquecrm.com Office: (+27)721418860

28

- Dreyer, J. 2013. 2013. First Phase Archaeological and Heritage Assessment of the housing developments at Melkstroom 563, Upington, Northern Cape. Report prepared for MDA Environmental Consultants: Bloemfontein.
- Korsman, S.A. & Meyer, A. 1999. Die Steentydperk en rotskuns. In: Bergh, J.S. (red.). Geskiedenisatlas van Suid-Afrika. Die vier noordelike provinsies. J.L. van Schaik: Pretoria.
- Lombard, M. 2011. Howieson's *Poort. McGraw Hill Year Book of Science & Technology*. Article ID: YB120253; Sequence Number 14.
- Lombard, M. & Parsons, I. 2008. Blade and bladelet function and variability in risk management during the last 2000 Years in the Northern Cape. South African Archaeological Bulletin 63: 18-27.
- Lombard, M., Wadley, L., Deacon, J., Wurz, S., Parsons, I., Mohapi, M. Swart, J. & Mitchell, P. 2012. South African and Lesotho Stone Age sequence updated. South African Archaeological Bulletin 67: 123-144.
- Kaplan, J. 2013a. Archaeological Impact Assessment the proposed upgrading of the KWV Upington Effluent Management Facility, Northern Cape Province. Report prepared for EnviroAfrica cc. ACRM: Cape Town.
- Kaplan, J. 2013b. Archaeological Impact Assessment proposed upgrading of the Louisevale Road Waste Water Treatment Facility in Upington, Northern Cape Province. Report prepared for EnviroAfrica. ACRM: Rondebosch.
- Kaplan, J. 2015. Heritage Impact Assessment, proposed high-speed test track on Portion 6 of No. 419 Steenkampspan near Upington. Report prepared for Mercedes Benz South Africa. ACRM: Cape Town.
- Kaplan, J. 2016. Archaeological Impact Assessment, proposed cultivation of pecan nut trees including associated infrastructure on the Farm Bethesda 238.38 and 335/38 Louisvale, near Upington, Northern Cape Province. Report prepared for Pieter Badenhorst Professional Services. ACRM: Cape Town.
- Kruger, N. 2016. Archaeological Impact Assessment (Aia) Of Areas Demaracted For The Nceda Special Economic Zone (Sez) Development Project, Upington, Northern Cape Province. Faerie Glen: Pretoria.
- Mitchell, P. 2002. The archaeology of Southern Africa. Cambridge: Cambridge University Press.
- Morris, A. 1995. The Einiqua: an analysis of the Kakamas skeletons. In: Smith A.B. (ed.) *Einiqualand: studies* of the Orange River frontier: 110-164.
- Morris, D. & Beaumont, P. 2004. *Archaeology in the Northern Cape: Some key sites*. SA3 Post-Conference Excursion, 8-10 April 2004. McGregor Museum: Kimberley.
- Morris, D. 2005. Report on a Phase 1 Archaeological Impact Assessment of proposed mining areas on the farms Ploegfontein, Klipbankfontein, Welgevonden, Leeuwfontein, Wolhaarkop and Kapstevel, west of Postmasburg, Northern Cape. Unpublished report. McGregor Museum: Kimberley.
- Morris, D. 2010. Upington Solar Thermal Plant: Archaeology: Specialist input for the Environmental Impact Assessment Phase and Environmental Management Plan for the proposed Upington Solar Thermal Plant, Northern Cape Province. Report prepared for Savannah Environmental. McGregor Museum: Kimberley.
- Morris, D. 2013. Proposed development of the Upington Solar Thermal Plants Two and Three within Portion 3 of the Farm McTaggarts Camp 435, west of Upington, Northern Cape: Scoping phase heritage input. Report prepared for Savannah Environmental. McGregor Museum: Kimberley.
- Morris, D. 2014. Proposed development of the Upington Solar Thermal Plant Three within Portion 3 of the Farm McTaggarts Camp 435 west of Upington, Northern Cape. Archaeological Impact Assessment. Savannah Environmental. McGregor Museum: Kimberley.
- Morris, D. 2018. Heritage Impact Assessment of proposed sand mining in the bed of a spruit on Olywenhoutsdrift-Suid, near Louisvale, Northern Cape. McGregor Museum: Kimberley.



Web: www.ubiquecrm.com Mail: info@ubiquecrm.com Office: (+27)721418860

29

- Nilssen, P. 2012. Phase 1a Archaeological Impact Assessment, the proposed building and operation of a bulk water supply line near Upington on Remaining Extent of the Farm Vaalkoppies No. 40 //Khara Hais Municipality. Report prepared for Irme Van Zyl Environmental Consultants. Klein Brak River.
- Mucina, L. & Rutherford, M.C. (eds) 2006. *The vegetation of South Africa,* Lesotho *and Swaziland*. Strelitzia 19. SANBI: Pretoria.
- Orton, J. 2015. HERITAGE IMACT ASSESSMENT FOR THE PROPOSED CULTIVATION OF NEW LANDS AT UPINGTON, GORDONIA MAGISTERIAL DISTRICT, NORTHERN CAPE. Muizenberg: ASHA Consulting (Pty) Ltd.
- Orton, J. & Webley, L. 2013. Heritage Impact Assessment for a proposed Hydro-Electric facility near Riemvasmaak, Northern Cape. Unpublished report. ACO Associates cc: St James.
- Pelser, A.J. & Lombard, M. 2013. A report on the archaeological investigation of Stone Age finds on the Paling 434, Hay Magisterial District, near Postmasburg in the Northern Cape Province. Unpublished EIA Report. Kia Batla Holdings: Craighall.
- Penn, N. 2005. The Forgotten Frontier: Colonist and Khoisan on the Cape's Northern Frontier in the 18th Century. Athens. Ohio University Press and Double Storey Books: Ohio and Cape Town.
- PGS Heritage. 2010b. Heritage Impact Assessment for the Proposed Lehating Mining (Pty) Ltd underground manganese mine on Portions of the Farm Lehating 714, approximately 20km northwest of Hotazel, Northern Cape Province. Pretoria.
- Porat, N., Chazan, M., Grun, Aubert, R., Eisenmann, V. & Horwitz, L. 2010. New radiometric ages for the Fauresmith industry from Kathu Pan, southern Africa: Implications for the Earlier to Middle Stone Age transition. *Journal of Archaeological Science* 37: 269-283.
- Ross, R. 1975. The!Kora Wars on the Orange River, 1830-1880. The Journal of African History, 16 (4): 561-576.
- Snyman, P.H.R. 2000. Changing tides. The story of ASSMANG. The Associated Manganese Mines of South Africa Limited: Johannesburg.
- Thackeray, A.I., Thackeray, J.F. & Beaumont, P.B. 1983. Excavations at the Blinkklipkop specularite mine near Postmasburg, Northern Cape, South African Archaeological Bulletin 38:17-25.
- Van der Walt, J. & Lombard, M. 2018. Kite-like structures in the Nama Karoo of South Africa. *Antiquity* (92) 363,e3: 1–6
- Van Schalkwyk, J.A. 2010a. Archaeological impact survey report for the land-use change on sections of the farm Vaalkoppies 40, Gordonia district, Northern Cape Province. Unpublished report 2010/JvS/069.
- Van Schalkwyk. J. 2014a. Cultural Heritage Impact Assessment for the proposed Township Development, Paballelo, Upington, //Khara Hais Municipality, Northern Cape. Report prepared for MEG Environmental Consultants. J Van Schalkwyk Heritage Consultant. Pretoria
- Van Schalkwyk, J. 2014b. Cultural Heritage Impact Assessment for the proposed township development, Louisevaleweg, Upington, //Khara Hais Municipality, Northern Cape. Report prepared for MEG Environmental Consultants. J Van Schalkwyk Heritage Consultant. Pretoria.
- Van Schalkwyk, J. 2014c. Cultural heritage impact assessment for the Proposed Township Development, Dakotaweg, Upington, //Khara Hais Municipality, Northern Cape Province
- Van Vollenhoven 2012a. A report on a cultural heritage baseline study for the proposed exploration activities at the Jacomynspan Project, Northern Cape Province. Unpublished report. Archaetnos: Groenkloof.
- Van Vollenhoven, A.C. 2012b. A report on a heritage impact assessment for the proposed SASOL CSP and CPV Project near Upington in the Northern Cape Province. Unpublished report. Archaetnos: Groenkloof.



Web: www.ubiquecrm.com Mail: info@ubiquecrm.com Office: (+27)721418860

30

- Van Vollenhoven, A.C. 2014a. A report on a cultural heritage impact assessment for the proposed exploration activities at the Jacomynspan Project, Northern Cape Province. Unpublished report. Archaetnos: Groenkloof.
- Van Warmelo, N.J. 1935. A Preliminary Survey of the Bantu Tribes of South Africa. Department of Native Affairs, *Ethnological Publications* Vol. V. Government Printer: Pretoria.
- Walker, S.J.H., Chazan, M. & Morris, D. 2013. *Kathu Pan: Location and Significance –* A report requested by SAHRA, Cape Town.
- Webley, L & Halkett, D. 2012. Heritage Impact Assessment: Proposed Kenhardt Photo-Voltaic Solar Power Plant On Remainder Of The Farm Klein Zwart Bast 188, Northern Cape Province. Unpublished report.
- Wilkins, J. 2010. Style, symbolling, and interaction in Middle Stone Age societies. *Explorations in Anthropology* 10(1):102–125.

ACTS

National Environmental Management Act, 1998 (Act 107 of 1998).

National Heritage Resources Act, 1999 (Act 25 of 1999).

SAHRA. 1999. Government Gazette 1999. National Heritage Resources Act No. 25 of 1999.

SAHRA. 2007. SG 2.2 SAHRA APM Guidelines: Minimum Standards for the Archaeological and

Palaeontological Components of Impact Assessment Reports.

SAHRA. 2008. Site Management Plans: Guidelines for the Development of Plans for the Management of Heritage Sites or Places. (see specifically Section 7). (www.sahra.org.za).

WEB

http://www.sahra.org.za/sahris

https://www.sahistory.org.za/article/kora



Web: www.ubiquecrm.com Mail: info@ubiquecrm.com Office: (+27)721418860

APPENDIX A

PALAEONTOLOGICAL DESKTOP ASSESSMENT OF THE PROPOSED SUBDIVISION, REZONING AND DEVELOPMENT OF ERF 4440, KURUMAN, GA-SEGONYANA LM, KURUMAN RD, NORTHERN CAPE



Web: www.ubiquecrm.com Mail: info@ubiquecrm.com Office: (+27)721418860

PALAEONTOLOGICAL DESKTOP ASSESSMENT OF THE PROPOSED SUBDIVISION, REZONING AND DEVELOPMENT OF ERF 4440, KURUMAN, GA-SEGONYANA LM, KURUMAN RD, NC PROVINCE

Compiled for:

UBIQUE Heritage Consultants
PO Box 51
Askham
8814

www.ubiquecrm.com

17 March 2019

Declaration of Independence

I, Elize Butler, declare that -

General declaration:

- I act as the independent palaeontological specialist in this application
- I will perform the work relating to the application in an objective manner, even if this results in views and findings that are not favourable to the applicant
- I declare that there are no circumstances that may compromise my objectivity in performing such work;
- I have expertise in conducting palaeontological impact assessments, including knowledge of the Act, Regulations and any guidelines that have relevance to the proposed activity;
- I will comply with the Act, Regulations and all other applicable legislation;
- I will take into account, to the extent possible, the matters listed in section 38 of the NHRA when preparing the application and any report relating to the application;
- I have no, and will not engage in, conflicting interests in the undertaking of the activity;
- I undertake to disclose to the applicant and the competent authority all material
 information in my possession that reasonably has or may have the potential of
 influencing any decision to be taken with respect to the application by the
 competent authority; and the objectivity of any report, plan or document to be
 prepared by myself for submission to the competent authority;
- I will ensure that information containing all relevant facts in respect of the
 application is distributed or made available to interested and affected parties and
 the public and that participation by interested and affected parties is facilitated in
 such a manner that all interested and affected parties will be provided with a
 reasonable opportunity to participate and to provide comments on documents that
 are produced to support the application;
- I will provide the competent authority with access to all information at my disposal regarding the application, whether such information is favourable to the applicant or not
- All the particulars furnished by me in this form are true and correct;
- I will perform all other obligations as expected a palaeontological specialist in terms of the Act and the constitutions of my affiliated professional bodies; and
- I realise that a false declaration is an offence in terms of regulation 71 of the Regulations and is punishable in terms of section 24F of the NEMA.

Disclosure of Vested Interest

I do not have and will not have any vested interest (either business, financial, personal or other) in the proposed activity proceeding other than remuneration for work performed in terms of the Regulations;

Palaeontological Desktop Assessment- Subdivision, Rezoning and Development of Erf 4440, Kuruman, Ga-Segonyana LM, Kuruman Rd, Northern Cape

PALAEONTOLOGICAL CONSULTANT:
CONTACT PERSON:

Banzai Environmental (Pty) Ltd

Elize Butler

Tel: +27 844478759

Email: elizebutler002@gmail.com

SIGNATURE:

Palaeontological Desktop Assessment- Subdivision, Rezoning and Development of Erf 4440, Kuruman, Ga-Segonyana LM, Kuruman Rd, Northern Cape

12 June 2020 Page iii

This Palaeontological Impact Assessment report has been compiled considering the National Environmental Management Act 1998 (NEMA) and Environmental Impact Regulations 2014 as amended, requirements for specialist reports, Appendix 6, as indicated in the table below.

Table 1 - NEMA Table

		Comment
Requirements of Appendix 6 – GN R326 EIA	Relevant section in	where not
Regulations of 7 April 2017	report	applicable.
	Page ii and Section 2	-
	of Report - Contact	
	details and company	
1.(1) (a) (i) Details of the specialist who prepared the report	and Appendix A	
(ii) The expertise of that person to compile a specialist report	Section 2 - refer to	-
including a curriculum vita	Appendix A	
(b) A declaration that the person is independent in a form as	Page ii of the report	-
may be specified by the competent authority	Page ii of the report	
(c) An indication of the scope of, and the purpose for which,	Section 4 Objective	-
the report was prepared	Section 4 – Objective	
	Section 5 -	-
	Geological and	
(cA) An indication of the quality and age of base data used	Palaeontological	
for the specialist report	history	
(cB) a description of existing impacts on the site, cumulative		-
impacts of the proposed development and levels of	Section 9	
acceptable change;		
(d) The duration, date and season of the site investigation		
and the relevance of the season to the outcome of the	Desktop Study	
assessment		
(e) a description of the methodology adopted in preparing		-
the report or carrying out the specialised process inclusive	Section 7 Approach	
of equipment and modelling used	and Methodology	
(f) details of an assessment of the specific identified		
sensitivity of the site related to the proposed activity or		
activities and its associated structures and infrastructure,		
inclusive of a site plan identifying site alternatives;	Desktop Study	
		No buffers or
		areas o
(g) An identification of any areas to be avoided, including		sensitivity
buffers	Section 6	identified
(h) A map superimposing the activity including the	Section 5 -	
associated structures and infrastructure on the	Geological and	

Palaeontological Desktop Assessment- Subdivision, Rezoning and Development of Erf 4440, Kuruman, Ga-Segonyana LM, Kuruman Rd, Northern Cape

Requirements of Appendix 6 – GN R326 EIA Regulations of 7 April 2017 environmental sensitivities of the site including areas to be avoided, including buffers; Section 7.1 – Assumptions and Limitation Section 1 and 10 Section 1 and 10 Section 1 and 10 N/A (I) Any conditions for inclusion in the EMPr or environmental authorisation (In) (I) A reasoned opinion as to whether the proposed activity, activities or portions thereof should be authorised and (In) (II) If the opinion is that the proposed activity, activities or portions thereof should be authorised, any avoidance, management and mitigation measures that should be included in the EMPr, and where applicable, the closure plan (Io) A description of any consultation process that was undertaken during the course of carrying out the study (I) A summary and copies if any comments that were received during any consultation process Relevant section in the palaelocation in shatory Palaeontological history Palaeontological history Palaeontological history Assumptions 7.1 – Assumptions on the instory Section 7.1 – Assumptions and Limitation Section 1 and 10 Section 1 a			Comment
environmental sensitivities of the site including areas to be avoided, including buffers; (i) A description of any assumptions made and any uncertainties or gaps in knowledge; (j) A description of the findings and potential implications of such findings on the impact of the proposed activity, including identified alternatives, on the environment (k) Any mitigation measures for inclusion in the EMPr (l) Any conditions for inclusion in the environmental authorisation (m) Any monitoring requirements for inclusion in the EMPr or environmental authorisation (n)(i) A reasoned opinion as to whether the proposed activity, activities or portions thereof should be authorised and (n)(ii) If the opinion is that the proposed activity, activities or portions thereof should be authorised, any avoidance, management and mitigation measures that should be included in the EMPr, and where applicable, the closure plan Not applicable. A public consultation process was handled as part of the EIA and EMP undertaken during the course of carrying out the study N/A Not applicable. To date no	Requirements of Appendix 6 – GN R326 EIA	Relevant section in	where not
avoided, including buffers; (i) A description of any assumptions made and any uncertainties or gaps in knowledge; (j) A description of the findings and potential implications of such findings on the impact of the proposed activity, including identified alternatives, on the environment (k) Any mitigation measures for inclusion in the EMPr (l) Any conditions for inclusion in the environmental authorisation (m) Any monitoring requirements for inclusion in the EMPr or environmental authorisation (n)(i) A reasoned opinion as to whether the proposed activity, activities or portions thereof should be authorised and (n)(iii) If the opinion is that the proposed activity, activities or portions thereof should be authorised, any avoidance, management and mitigation measures that should be included in the EMPr, and where applicable, the closure plan Not applicable. A public consultation process was handled as part of the EIA and EMP undertaken during the course of carrying out the study Not applicable. To date no	Regulations of 7 April 2017	report	applicable.
(i) A description of any assumptions made and any uncertainties or gaps in knowledge; (j) A description of the findings and potential implications of such findings on the impact of the proposed activity, including identified alternatives, on the environment (k) Any mitigation measures for inclusion in the EMPr (l) Any conditions for inclusion in the environmental authorisation (m) Any monitoring requirements for inclusion in the EMPr or environmental authorisation (m) Any monitoring requirements for inclusion in the EMPr or environmental authorisation (n)(i) A reasoned opinion as to whether the proposed activity, activities or portions thereof should be authorised and (n)(iii) If the opinion is that the proposed activity, activities or portions thereof should be authorised, any avoidance, management and mitigation measures that should be included in the EMPr, and where applicable, the closure plan Not applicable. A public consultation process was handled as part of the EIA and EMP nundertaken during the course of carrying out the study (o) A description of any consultation process that was undertaken during the course of carrying out the study (p) A summary and copies if any comments that were	environmental sensitivities of the site including areas to be	Palaeontological	
(i) A description of any assumptions made and any uncertainties or gaps in knowledge; (ji) A description of the findings and potential implications of such findings on the impact of the proposed activity, including identified alternatives, on the environment (k) Any mitigation measures for inclusion in the EMPr (l) Any conditions for inclusion in the environmental authorisation (m) Any monitoring requirements for inclusion in the EMPr or environmental authorisation (n)(i) A reasoned opinion as to whether the proposed activity, activities or portions thereof should be authorised and (n)(ii) If the opinion is that the proposed activity, activities or portions thereof should be authorised, any avoidance, management and mitigation measures that should be included in the EMPr, and where applicable, the closure plan Not applicable. A public consultation process was handled as part of the EIA and EMP (o) A description of any consultation process that was undertaken during the course of carrying out the study Not applicable. To date no	avoided, including buffers;	history	
uncertainties or gaps in knowledge; (i) A description of the findings and potential implications of such findings on the impact of the proposed activity, including identified alternatives, on the environment (k) Any mitigation measures for inclusion in the EMPr (ii) Any conditions for inclusion in the environmental authorisation (m) Any monitoring requirements for inclusion in the EMPr or environmental authorisation (n)(i) A reasoned opinion as to whether the proposed activity, activities or portions thereof should be authorised and (n)(ii) If the opinion is that the proposed activity, activities or portions thereof should be authorised, any avoidance, management and mitigation measures that should be included in the EMPr, and where applicable, the closure plan Not applicable. A public consultation process that was undertaken during the course of carrying out the study (o) A description of any consultation process that was undertaken during the course of carrying out the study Limitation Section 1 and 10 Non required N/A Non required N/A Section 1 and 10 Not applicable. A public consultation process was handled as part of the EIA and EMP N/A Not applicable. To date no		Section 7.1 -	-
(i) A description of the findings and potential implications of such findings on the impact of the proposed activity, including identified alternatives, on the environment (k) Any mitigation measures for inclusion in the EMPr (l) Any conditions for inclusion in the environmental authorisation (m) Any monitoring requirements for inclusion in the EMPr or environmental authorisation (m)(ii) A reasoned opinion as to whether the proposed activity, activities or portions thereof should be authorised and (n)(iii) If the opinion is that the proposed activity, activities or portions thereof should be authorised, any avoidance, management and mitigation measures that should be included in the EMPr, and where applicable, the closure plan Not applicable. A public consultation process that was undertaken during the course of carrying out the study (p) A summary and copies if any comments that were	(i) A description of any assumptions made and any	Assumptions and	
such findings on the impact of the proposed activity, including identified alternatives, on the environment (k) Any mitigation measures for inclusion in the EMPr (l) Any conditions for inclusion in the environmental authorisation (m) Any monitoring requirements for inclusion in the EMPr or environmental authorisation (m)(i) A reasoned opinion as to whether the proposed activity, activities or portions thereof should be authorised and (n)(ii) If the opinion is that the proposed activity, activities or portions thereof should be authorised, any avoidance, management and mitigation measures that should be included in the EMPr, and where applicable, the closure plan Not applicable. A public consultation process was handled as part of the EIA and EMP undertaken during the course of carrying out the study (p) A summary and copies if any comments that were	uncertainties or gaps in knowledge;	Limitation	
including identified alternatives, on the environment (k) Any mitigation measures for inclusion in the EMPr (l) Any conditions for inclusion in the environmental authorisation (m) Any monitoring requirements for inclusion in the EMPr or environmental authorisation (m) (ii) A reasoned opinion as to whether the proposed activity, activities or portions thereof should be authorised and (n) (iii) If the opinion is that the proposed activity, activities or portions thereof should be authorised, any avoidance, management and mitigation measures that should be included in the EMPr, and where applicable, the closure plan Not applicable. A public consultation process that was undertaken during the course of carrying out the study Not applicable. To date no	(j) A description of the findings and potential implications of		
(k) Any mitigation measures for inclusion in the EMPr (l) Any conditions for inclusion in the environmental authorisation (m) Any monitoring requirements for inclusion in the EMPr or environmental authorisation (m) (ii) A reasoned opinion as to whether the proposed activity, activities or portions thereof should be authorised and (n) (iii) If the opinion is that the proposed activity, activities or portions thereof should be authorised, any avoidance, management and mitigation measures that should be included in the EMPr, and where applicable, the closure plan Not applicable. A public consultation process that was undertaken during the course of carrying out the study Not applicable. To date no	such findings on the impact of the proposed activity,	Section 1 and 10	
(I) Any conditions for inclusion in the environmental authorisation (m) Any monitoring requirements for inclusion in the EMPr or environmental authorisation (n)(i) A reasoned opinion as to whether the proposed activity, activities or portions thereof should be authorised and (n)(ii) If the opinion is that the proposed activity, activities or portions thereof should be authorised, any avoidance, management and mitigation measures that should be included in the EMPr, and where applicable, the closure plan Not applicable. A public consultation process was handled as part of the EIA and EMP undertaken during the course of carrying out the study Not applicable. To date no	including identified alternatives, on the environment		
authorisation (m) Any monitoring requirements for inclusion in the EMPr or environmental authorisation (n)(i) A reasoned opinion as to whether the proposed activity, activities or portions thereof should be authorised and (n)(ii) If the opinion is that the proposed activity, activities or portions thereof should be authorised, any avoidance, management and mitigation measures that should be included in the EMPr, and where applicable, the closure plan Not applicable. A public consultation process was handled as part of the EIA and EMP undertaken during the course of carrying out the study Not applicable. To date no	(k) Any mitigation measures for inclusion in the EMPr	N/A	
(m) Any monitoring requirements for inclusion in the EMPr or environmental authorisation (n)(i) A reasoned opinion as to whether the proposed activity, activities or portions thereof should be authorised and (n)(ii) If the opinion is that the proposed activity, activities or portions thereof should be authorised, any avoidance, management and mitigation measures that should be included in the EMPr, and where applicable, the closure plan Not applicable. A public consultation process was handled as part of the EIA and EMP undertaken during the course of carrying out the study (p) A summary and copies if any comments that were	(I) Any conditions for inclusion in the environmental		Non required
or environmental authorisation (n)(i) A reasoned opinion as to whether the proposed activity, activities or portions thereof should be authorised and (n)(ii) A reasoned opinion regarding the acceptability of the proposed activity or activities; and (n)(ii) If the opinion is that the proposed activity, activities or portions thereof should be authorised, any avoidance, management and mitigation measures that should be included in the EMPr, and where applicable, the closure plan Not applicable. A public consultation process was handled as part of the EIA and EMP undertaken during the course of carrying out the study Not applicable. To date no	authorisation	N/A	
(n)(i) A reasoned opinion as to whether the proposed activity, activities or portions thereof should be authorised and (n)(iA) A reasoned opinion regarding the acceptability of the proposed activity or activities; and (n)(ii) If the opinion is that the proposed activity, activities or portions thereof should be authorised, any avoidance, management and mitigation measures that should be included in the EMPr, and where applicable, the closure plan Not applicable. A public consultation process was handled as part of the EIA and EMP undertaken during the course of carrying out the study (p) A summary and copies if any comments that were	(m) Any monitoring requirements for inclusion in the EMPr		
activity, activities or portions thereof should be authorised and (n)(iA) A reasoned opinion regarding the acceptability of the proposed activity or activities; and (n)(ii) If the opinion is that the proposed activity, activities or portions thereof should be authorised, any avoidance, management and mitigation measures that should be included in the EMPr, and where applicable, the closure plan Not applicable. A public consultation process was handled as part of the EIA (o) A description of any consultation process that was undertaken during the course of carrying out the study N/A Not applicable. A public consultation process that was part of the EIA and EMP process. Not applicable. To date no	or environmental authorisation	Section 1 and 10	
and (n)(iA) A reasoned opinion regarding the acceptability of the proposed activity or activities; and (n)(ii) If the opinion is that the proposed activity, activities or portions thereof should be authorised, any avoidance, management and mitigation measures that should be included in the EMPr, and where applicable, the closure plan Not applicable. A public consultation process was handled as part of the EIA (o) A description of any consultation process that was undertaken during the course of carrying out the study N/A Not applicable. To date no	(n)(i) A reasoned opinion as to whether the proposed	Section 1 and 10	
(n)(iA) A reasoned opinion regarding the acceptability of the proposed activity or activities; and (n)(ii) If the opinion is that the proposed activity, activities or portions thereof should be authorised, any avoidance, management and mitigation measures that should be included in the EMPr, and where applicable, the closure plan Not applicable. A public consultation process was handled as part of the EIA and EMP undertaken during the course of carrying out the study N/A Not applicable. A public consultation process that was undertaken during the course of carrying out the study N/A Not applicable. To date no	activity, activities or portions thereof should be authorised		
proposed activity or activities; and (n)(ii) If the opinion is that the proposed activity, activities or portions thereof should be authorised, any avoidance, management and mitigation measures that should be included in the EMPr, and where applicable, the closure plan Not applicable. A public consultation process was handled as part of the EIA (o) A description of any consultation process that was undertaken during the course of carrying out the study N/A Not applicable. To date no	and		
(n)(ii) If the opinion is that the proposed activity, activities or portions thereof should be authorised, any avoidance, management and mitigation measures that should be included in the EMPr, and where applicable, the closure plan Not applicable. A public consultation process was handled as part of the EIA and EMP undertaken during the course of carrying out the study (p) A summary and copies if any comments that were	(n)(iA) A reasoned opinion regarding the acceptability of the		
portions thereof should be authorised, any avoidance, management and mitigation measures that should be included in the EMPr, and where applicable, the closure plan Not applicable. A public consultation process was handled as part of the EIA and EMP undertaken during the course of carrying out the study (p) A summary and copies if any comments that were	proposed activity or activities; and		
management and mitigation measures that should be included in the EMPr, and where applicable, the closure plan Not applicable. A public consultation process was handled as part of the EIA and EMP undertaken during the course of carrying out the study (p) A summary and copies if any comments that were	(n)(ii) If the opinion is that the proposed activity, activities or		-
included in the EMPr, and where applicable, the closure plan Not applicable. A public consultation process was handled as part of the EIA and EMP undertaken during the course of carrying out the study (p) A summary and copies if any comments that were	portions thereof should be authorised, any avoidance,		
plan Not applicable. A public consultation process was handled as part of the EIA and EMP undertaken during the course of carrying out the study (p) A summary and copies if any comments that were Not applicable. To date no	management and mitigation measures that should be	Section 10	
Not applicable. A public consultation process was handled as part of the EIA and EMP undertaken during the course of carrying out the study (p) A summary and copies if any comments that were	included in the EMPr, and where applicable, the closure		
applicable. A public consultation process was handled as part of the EIA and EMP undertaken during the course of carrying out the study (p) A summary and copies if any comments that were	plan		
public consultation process was handled as part of the EIA (o) A description of any consultation process that was undertaken during the course of carrying out the study N/A Not applicable. To date no			Not
consultation process was handled as part of the EIA (o) A description of any consultation process that was undertaken during the course of carrying out the study N/A process. Not applicable. To date no			applicable. A
process was handled as part of the EIA (o) A description of any consultation process that was undertaken during the course of carrying out the study N/A Not applicable. To date no			public
handled as part of the EIA (o) A description of any consultation process that was undertaken during the course of carrying out the study N/A Not applicable. To date no			consultation
part of the EIA (o) A description of any consultation process that was undertaken during the course of carrying out the study N/A Not applicable. To date no			process was
(o) A description of any consultation process that was undertaken during the course of carrying out the study N/A Not applicable. To date no			handled as
undertaken during the course of carrying out the study N/A process. Not applicable. To (p) A summary and copies if any comments that were date no			part of the EIA
(p) A summary and copies if any comments that were date no	(o) A description of any consultation process that was		and EMP
(p) A summary and copies if any comments that were applicable. To date no	undertaken during the course of carrying out the study	N/A	process.
(p) A summary and copies if any comments that were date no			Not
			applicable. To
received during any consultation process N/A comments	(p) A summary and copies if any comments that were		date no
	received during any consultation process	N/A	comments

Palaeontological Desktop Assessment- Subdivision, Rezoning and Development of Erf 4440, Kuruman, Ga-Segonyana LM, Kuruman Rd, Northern Cape

		Comment
Requirements of Appendix 6 – GN R326 EIA	Relevant section in	where not
Regulations of 7 April 2017	report	applicable.
		regarding
		heritage
		resources
		that require
		input from a
		specialist
		have been
		raised.
(q) Any other information requested by the competent		Not
authority.	N/A	applicable.
(2) Where a government notice by the Minister provides for	Section 3 compliance	
any protocol or minimum information requirement to be	with SAHRA	
applied to a specialist report, the requirements as indicated	guidelines	
in such notice will apply.		

EXECUTIVE SUMMARY

UBIQUE Heritage Consultants appointed Banzai Environmental (Pty) Ltd to undertake a Palaeontological Desktop Assessment assessing the palaeontological impact of the proposed Subdivision, Rezoning and Development of Erf 4440, Kuruman, Ga-Segonyana LM, Kuruman Rd, Northern Cape Province. According to the National Heritage Resources Act (Act No 25 of 1999, Section 38), a Palaeontological Impact Assessment is required to identify the occurrence of fossils within the proposed development footprint and to calculate the impact of the development on the palaeontological resources.

The planned development is underlain by the Precambrian carbonate rocks of the Campbell Rand Subgroup (Ghaap Subgroup, Transvaal Supergroup). According to the South African Heritage Resources Information System, the Palaeontological Sensitivity of the Campbell Rand Subgroup is moderate (Almond and Pether 2008, SAHRIS website).

It is therefore considered that the proposed Subdivision, Rezoning and Development of Erf 4440, Kuruman, Ga-Segonyana LM, Kuruman Rd, Northern Cape Province is deemed appropriate and feasible and will not lead to detrimental impacts on the palaeontological resources of the area. Thus, the construction and operation of the facility may be authorised as the whole extent of the development footprint is not considered sensitive in terms of palaeontological resources.

If fossil remains are discovered during any phase of construction, either on the surface or exposed by excavations the ECO/site manager in charge of these developments must be informed immediately. These discoveries ought to be secured (preferably *in situ*) and the ECO/site manager ought to alert SAHRA so that appropriate mitigation (documented and collection) can be undertaken by a professional palaeontologist.

The specialist would need a collection permit from SAHRA. Fossil material must be curated in an approved collection (museum or university), and all fieldwork and reports should meet the minimum standards for palaeontological impact studies developed by SAHRA.

12 June 2020 Page vii

TABLE OF CONTENT

1	INTRODUCTION	1
2	QUALIFICATIONS AND EXPERIENCE OF THE AUTHOR	5
3	LEGISLATION	5
3.1	National Heritage Resources Act (25 of 1999)	5
4	OBJECTIVE	5
5	GEOLOGICAL AND PALAEONTOLOGICAL HISTORY	7
6	GEOGRAPHICAL LOCATION OF THE SITE	12
7	Methods	12
7.1	Assumptions and Limitations	12
8	Additional Information Consulted	12
9	IMPACT ASSESSMENT METHODOLOGY	13
10	FINDINGS AND RECOMMENDATIONS	16
11	REFERENCES	17

LIST OF FIGURES

Figure 1: Google Earth Image of the proposed development of Erf 4440, Kuruman, Ga-Segonyana LM, Kuruman Rd, Northern Cape Province. 2

Figure 2: Locality map of the proposed development of Erf 4440, Kuruman, Ga-Segonyana LM, Kuruman Rd, Northern Cape Province. 3

Figure 3: Topographical map of the proposed development of Erf 4440, Kuruman, Ga-Segonyana LM, Kuruman Rd, Northern Cape Province. 4

Figure 4: Extract of the 1:250 000- 2722 Kuruman Geological Map (Council for Geoscience, Pretoria) indicating the position of the proposed development of Erf 4440, Kuruman, Ga-Segonyana LM, Kuruman Rd, Northern Cape Province. The Kuruman study area is underlain by the Campbell Rand Group of the Transvaal Supergroup 9

Figure 5: Stratigraphy of the Transvaal Supergroup of the Ghaap Plateau Basin. The proposed development in the Campbell Rand Subgroup (Ventersdorp Supergroup) is indicated in blue (Eriksson, et al. 2006). 11

Figure 6: Example of a well-preserved stromatolite from the Archaean Era. 12

LIST OF TABLES

Table 1 - NEMA Table iv

Table 3: The rating system 13

Appendix A: CV

12 June 2020 Page viii

TERMINOLOGY AND ABBREVIATIONS

Cultural significance

This means aesthetic, architectural, historical, scientific, social, spiritual, linguistic or technological value or significance

Development

This means any physical intervention, excavation, or action, other than those caused by natural forces, which may in the opinion of the heritage authority in any way result in a change to the nature, appearance or physical nature of a place or influence its stability and future well-being, including:

construction, alteration, demolition, removal or change in use of a place or a structure at a place;

carrying out any works on or over or under a place;

subdivision or consolidation of land comprising a place, including the structures or airspace of a place;

constructing or putting up for display signs or boards;

any change to the natural or existing condition or topography of land; and any removal or destruction of trees, or removal of vegetation or topsoil

Fossil

Mineralised bones of animals, shellfish, plants and marine animals. A trace fossil is the track or footprint of a fossil animal that is preserved in stone or consolidated sediment.

Heritage

That which is inherited and forms part of the National Estate (historical places, objects, fossils as defined by the National Heritage Resources Act 25 of 1999).

Palaeontology

Any fossilised remains or fossil trace of animals or plants which lived in the geological past, other than fossil fuels or fossiliferous rock intended for industrial use, and any site which contains such fossilised remains or trace.

Abbreviations	Description	
AIA	Archaeological Impact Assessment	
ASAPA	Association of South African Professional Archaeologists	
CRM	Cultural Resource Management	
DEA	Department of Environmental Affairs	
ECO	Environmental Control Officer	
EIA practitioner	Environmental Impact Assessment Practitioner	

Palaeontological Desktop Assessment- Subdivision, Rezoning and Development of Erf 4440, Kuruman, Ga-Segonyana LM, Kuruman Rd, Northern Cape

Abbreviations	Description	
EIA	Environmental Impact Assessment	
ESA	Early Stone Age	
GPS	Global Positioning System	
HIA	Heritage Impact Assessment	
I&AP	Interested & Affected Party	
LSA	Late Stone Age	
LIA	Late Iron Age	
MSA	Middle Stone Age	
MIA	Middle Iron Age	
NEMA	National Environmental Management Act	
NHRA	National Heritage Resources Act	
PHRA	Provincial Heritage Resources Authority	
PSSA	Palaeontological Society of South Africa	
SADC	Southern African Development Community	
SAHRA	South African Heritage Resources Agency	

INTRODUCTION

Ga-Segonyana Local Municipality appointed UBIQUE Heritage Consultants to conduct the Heritage Impact Assessment for the Subdivision, Rezoning and Development of Erf 4440, Kuruman, Ga-Segonyana LM, Kuruman Rd, Northern Cape Province (Figure 1-3).



Figure 9: Google Earth Image of the proposed development of Erf 4440, Kuruman, Ga-Segonyana LM, Kuruman Rd, Northern Cape Province.

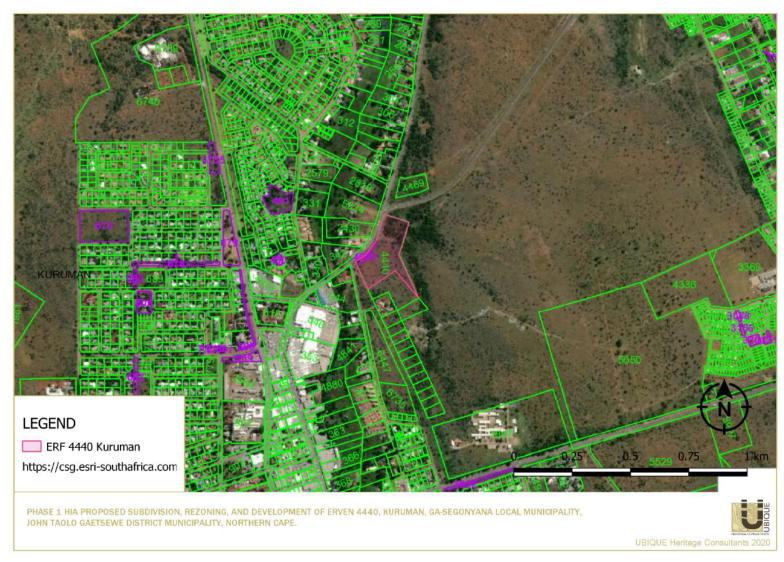


Figure 10: Locality map of the proposed development of Erf 4440, Kuruman, Ga-Segonyana LM, Kuruman Rd, Northern Cape Province.

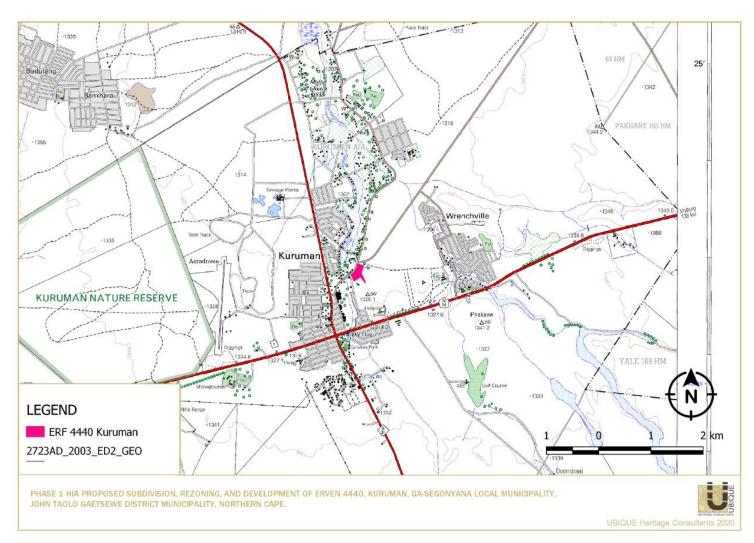


Figure 11: Topographical map of the proposed development of Erf 4440, Kuruman, Ga-Segonyana LM, Kuruman Rd, Northern Cape Province.

QUALIFICATIONS AND EXPERIENCE OF THE AUTHOR

The author (Elize Butler) has an MSc in Palaeontology from the University of the Free State, Bloemfontein, South Africa. She has been working in Palaeontology for more than twenty-four years. She has extensive experience in locating, collecting and curating fossils, including exploration field trips in search of new localities in the Karoo Basin. She has been a member of the Palaeontological Society of South Africa for 14 years. She has been conducting PIAs since 2014.

LEGISLATION

National Heritage Resources Act (25 of 1999)

Cultural Heritage in South Africa, includes all heritage resources, is protected by the National Heritage Resources Act (Act 25 of 1999) (NHRA). Heritage resources as defined in Section 3 of the Act include "all objects recovered from the soil or waters of South Africa, including archaeological and palaeontological objects and material, meteorites and rare geological specimens".

Palaeontological heritage is unique and non-renewable and is protected by the NHRA. Palaeontological resources may not be unearthed, moved, broken or destroyed by any development without prior assessment and without a permit from the relevant heritage resources authority as per section 35 of the NHRA.

This Palaeontological Desktop Assessment forms part of the Heritage Impact Assessment (HIA) and adhere to the conditions of the Act. According to **Section 38 (1)**, an HIA is required to assess any potential impacts to palaeontological heritage within the development footprint where:

the construction of a road, wall, power line, pipeline, canal or other similar form of linear development or barrier exceeding 300 m in length;

the construction of a bridge or similar structure exceeding 50 m in length;

any development or other activity which will change the character of a site—(exceeding 5 000 m^2 in extent; or

involving three or more existing erven or subdivisions thereof; or

involving three or more erven or divisions thereof which have been consolidated within the past five years; or

the costs of which will exceed a sum set in terms of regulations by SAHRA or a provincial heritage resources authority

the re-zoning of a site exceeding 10 000 m² in extent;

or any other category of development provided for in regulations by SAHRA or a Provincial heritage resources authority.

OBJECTIVE

Palaeontological Desktop Assessment- Subdivision, Rezoning and Development of Erf 4440, Kuruman, Ga-Segonyana LM, Kuruman Rd, Northern Cape

The objective of a Palaeontological Impact Assessment (PIA) is to determine the impact of the development on potential palaeontological material at the site.

According to the "SAHRA APM Guidelines: Minimum Standards for the Archaeological and Palaeontological Components of Impact Assessment Reports" the aims of the PIA are: 1) to **identify** the palaeontological status of the exposed as well as rock formations just below the surface in the development footprint 2) to estimate the **palaeontological importance** of the formations 3) to determine the **impact** on fossil heritage; and 4) to recommend how the developer ought to protect or mitigate damage to fossil heritage.

The terms of reference of a PIA are as follows:

General Requirements:

Adherence to the content requirements for specialist reports in accordance with Appendix 6 of the EIA Regulations 2014, as amended;

Adherence to all applicable best practice recommendations, appropriate legislation and authority requirements;

Submit a comprehensive overview of all appropriate legislation, guidelines;

Description of the proposed project and provide information regarding the developer and consultant who commissioned the study;

Description and location of the proposed development and provide geological and topographical maps:

Provide Palaeontological and geological history of the affected area;

Identification sensitive areas to be avoided (providing shapefiles/kmls) in the proposed development;

Evaluation of the significance of the planned development during the Pre-construction, Construction, Operation, Decommissioning Phases and Cumulative impacts. Potential impacts should be rated in terms of the direct, indirect and cumulative:

- a. **Direct impacts** are impacts that are caused directly by the activity and generally occur at the same time and at the place of the activity.
- b. **Indirect impacts** of an activity are indirect or induced changes that may occur as a result of the activity.
- c. Cumulative impacts are impacts that result from the incremental impact of the proposed activity on a common resource when added to the impacts of other past, present or reasonably foreseeable future activities.

Fair assessment of alternatives (infrastructure alternatives have been provided);

Recommend mitigation measures to minimise the impact of the proposed development; and Implications of specialist findings for the proposed development (such as permits, licenses etc).

Palaeontological Desktop Assessment- Subdivision, Rezoning and Development of Erf 4440, Kuruman, Ga-Segonyana LM, Kuruman Rd, Northern Cape

GEOLOGICAL AND PALAEONTOLOGICAL HISTORY

The geology of the proposed Subdivision, Rezoning and Development of Erf 4440, Kuruman, Ga-Segonyana LM, Kuruman Rd, Northern Cape Province is represented on the 1:250 000- 2722 Kuruman Geological Map (Council for Geoscience, Pretoria). The planned development is underlain by the Precambrian carbonate rocks of the Campbell Rand Subgroup (Ghaap Subgroup, Transvaal Supergroup) (Figure 4-5). According to the South African Heritage Resources Information System the Palaeontological Sensitivity of the Campbell Rand Subgroup is moderate (Almond and Pether 2008, SAHRIS website).

The Transvaal Supergroup is preserved in three structural basins on the Kaapvaal Craton of South Africa namely the Griqualand West Basin, Transvaal Basin, as well as the Kanye Basin in Botswana. The Griqualand West Basin can be subdivided into the Ghaap Plateau and Prieska sub basins. The geometry of the three basins is mostly stratiform with the exclusion of the volcanic precursor of the Kanye Basin and parts of the Griqualand West Basin. Extensive deformation has taken place in the south-western portion of the Griqualand West Basin.

Kuruman is in the **Griqualand West Basin**, Northern Cape Province which consists of clastic sediments as well as volcanic rocks, diamictites and banded iron formations. Manganese deposits is present in the Hotazel Formation, upper Postmasburg Group (approximately 2222 Ma). The Vryburg Formation is the basal unit and overlies unconformably the granite and rocks of the Ventersdorp Supergroup. The Campbell Group overlies the Vryburg Formation and consists of the Schmidtsdrif Formation and the upper Ghaap Plateau Formation. The Griquatown Group is divided into two formations namely the Asbestos Hills and Koegas Formations. The Gamagara Formation follows and is positioned on the Maremane Anticline and is overlain by the Makganyene Formation. The Cox Group comprises of the lower Ongeluk Formation and the upper Voëlwater Formation. The Ongeluk Formation was deposited under water and reaches a thickness of between 400 and 900 m. This Formation is basal and is mainly volcanic (Visser 1989). Manganese is present in the upper Voëlwater Formation (Snyman 1996). According to Kent (1980) and Snyman (1996) Griqualand West Basin attains a maximum thickness of 4500 m.

Algal growth structures, also known as "Stromatolites", are fossil structures described from the dolomites of the Transvaal Supergroup. Stromatolites are layered mounds, columns and sheet-like sedimentary rocks. These structures were originally formed by the growth of layer upon layer of cyanobacteria, a single-celled photosynthesizing microbe. Cyanobacteria are prokaryotic cells (simplest form of modern carbon-bases life). Stromatolites are first found in Precambrian rocks and are known as the earliest known fossils. The oxygen atmosphere that we depend on was generated by numerous cyanobacteria photosynthesizing during the Archaean and Proterozoic Era. Some stromatolites in the Ghaap Plateau of the Northern Cape are exceptionally well preserved (McCarthy & Rubidge 2005, Eriksson et al. 2006). The presence of oder Archaean stromatolites

Palaeontological Desktop Assessment- Subdivision, Rezoning and Development of Erf 4440, Kuruman, Ga-Segonyana LM, Kuruman Rd, Northern Cape

from the Ghaap Group have been reviewed by Schopf (2006). Stromatolites and oolites from the Transvaal Supergroup have been described by various authors (Eriksson and Altermann, 1998). Detailed descriptions of South African Archaean stromatolites are available in the literature (Altermann, 2001; Buick, 2001; and Schopf, 2006).

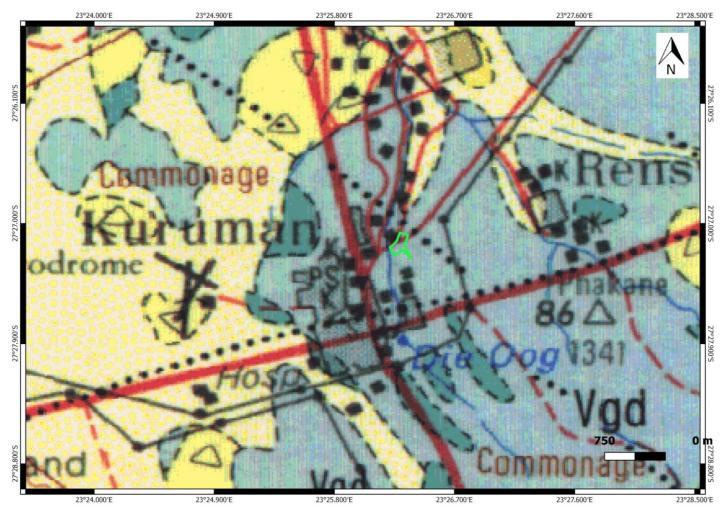
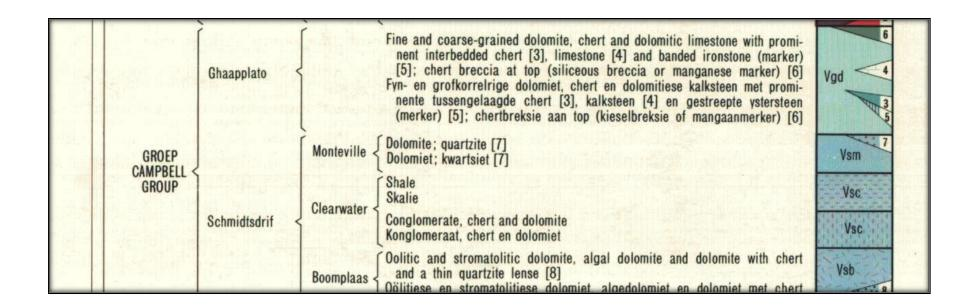


Figure 12: Extract of the 1:250 000- 2722 Kuruman Geological Map (Council for Geoscience, Pretoria) indicating the position of the proposed development of Erf 4440, Kuruman, Ga-Segonyana LM, Kuruman Rd, Northern Cape Province. The Kuruman study area is underlain by the Campbell Rand Group of the Transvaal Supergroup



Legend to Map and short explanation.

Vgd – Campbell Rand Subgroup (Ghaap Subgroup, Transvaal Supergroup)- consists of coarse and-fine grained dolomite, chert and dolomitic limestone with conspicuous interbedded chert, limestone and banded ironstone with chert breccia at the top ert

.

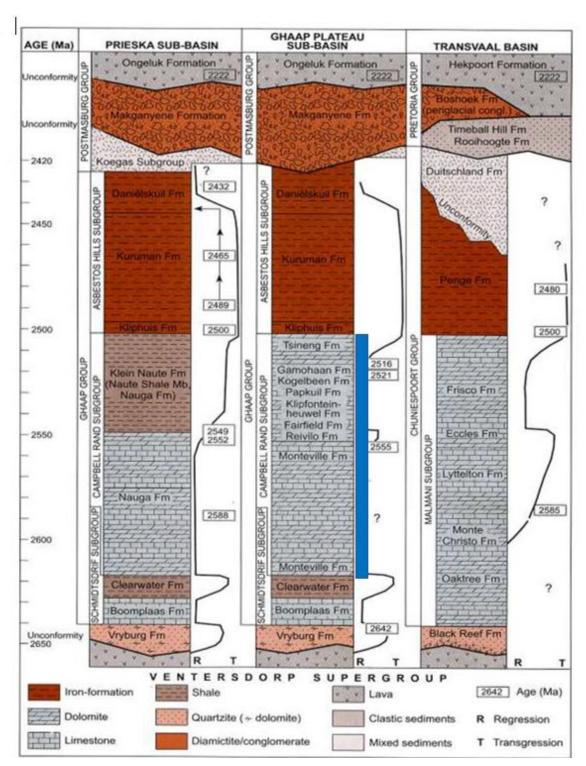


Figure 13: Stratigraphy of the Transvaal Supergroup of the Ghaap Plateau Basin. The proposed development in the Campbell Rand Subgroup (Ventersdorp Supergroup) is indicated in blue (Eriksson, et al. 2006).



Figure 14: Example of a well-preserved stromatolite from the Archaean Era.

• GEOGRAPHICAL LOCATION OF THE SITE

The approximate centre site co-ordinates are 27°27'9.88"S 23°26'17.78"E

The development is located at the c/o Cunningham Avenue and Seodin Road in Kuruman.

Methods

The aim of a desktop study is to evaluate the risk to palaeontological heritage in the proposed development. This include all trace fossils and fossils. All available information is consulted to compile a desktop study and includes: Palaeontological impact assessment reports in the same area; aerial photos and Google Earth images, topographical as well as geological maps.

o Assumptions and Limitations

When conducting a PIA several factors can affect the accuracy of the assessment. The focal point of geological maps is the geology of the area and the sheet explanations were not meant to focus on palaeontological heritage. Many inaccessible regions of South Africa have not been reviewed by palaeontologists and data is generally based on aerial photographs. Locality and geological information of museums and universities databases have not been kept up to date or data collected in the past have not always been accurately documented.

Comparable Assemblage Zones in other areas is used to provide information on the existence of fossils in an area which was not yet been documented. When similar Assemblage Zones and geological formations for Desktop studies is used it is generally **assumed** that exposed fossil heritage is present within the footprint. A field-assessment is thus necessary to improve the accuracy of the desktop assessment

Additional Information Consulted

Palaeontological Desktop Assessment- Subdivision, Rezoning and Development of Erf 4440, Kuruman, Ga-Segonyana LM, Kuruman Rd, Northern Cape

In compiling this report the following sources were consulted:

Geological map 1:100 000, Geology of the Republic of South Africa (Visser 1984)

1:250 000- 2722 Kuruman Geological Map (Council for Geoscience, Pretoria)

A Google Earth map with polygons of the proposed development was obtained from Ubique Heritage.

IMPACT ASSESSMENT METHODOLOGY

Impact assessment must take account of the nature, scale and duration of impacts on the environment whether such impacts are positive or negative. Each impact is also assessed according to the following project phases:

- Construction
- Operation
- Decommissioning

Where necessary, the proposal for mitigation or optimisation of an impact should be detailed. A brief discussion of the impact and the rationale behind the assessment of its significance should also be included. The rating system is applied to the potential impacts on the receiving environment and includes an objective evaluation of the mitigation of the impact. In assessing the significance of each impact the following criteria is used:

Table 2: The rating system

NATURE

Include a brief description of the impact of environmental parameter being assessed in the context of the project. This criterion includes a brief written statement of the environmental aspect being impacted upon by a particular action or activity.

and project. This district morades a short whiteh district of the chivilent adject somig			
impacted upon by a particular action or activity.			
The Nat	ture of the Impact is the possible	destruction of fossil heritage	
GEOGR	RAPHICAL EXTENT		
This is o	defined as the area over which the	e impact will be experienced.	
1	Site	The impact will only affect the site.	
2	Local/district	Will affect the local area or district.	
3	Province/region	Will affect the entire province or region.	
4	International and National	Will affect the entire country.	
PROBA	PROBABILITY		
This des	This describes the chance of occurrence of an impact.		
1	Unlikely	The chance of the impact occurring is extremely low (Less	
		than a 25% chance of occurrence).	
2	Possible	The impact may occur (Between a 25% to 50% chance of	
		occurrence).	

Palaeontological Desktop Assessment- Subdivision, Rezoning and Development of Erf 4440, Kuruman, Ga-Segonyana LM, Kuruman Rd, Northern Cape

3	Probable	The impact will likely occur (Between a 50% to 75%	
		chance of occurrence).	
4	Definite	Impact will certainly occur (Greater than a 75% chance of	
		occurrence).	
DURA	DURATION		
This d	escribes the duration of the impac	ts. Duration indicates the lifetime of the impact as a result of	
the pr	oposed activity.		
1	Short term	The impact will either disappear with mitigation or will be	
		mitigated through natural processes in a span shorter	
		than the construction phase $(0 - 1 \text{ years})$, or the impact	
		will last for the period of a relatively short construction	
		period and a limited recovery time after construction,	
		thereafter it will be entirely negated $(0 - 2 \text{ years})$.	
2	Medium term	The impact will continue or last for some time after the	
		construction phase but will be mitigated by direct human	
		action or by natural processes thereafter (2 – 10 years).	
3	Long term	The impact and its effects will continue or last for the	
		entire operational life of the development, but will be	
		mitigated by direct human action or by natural processes	
		thereafter (10 – 30 years).	
4	Permanent	The only class of impact that will be non-transitory.	
		Mitigation either by man or natural process will not occur	
		in such a way or such a time span that the impact can be	
		considered indefinite.	
INTEN	ISITY/ MAGNITUDE		
Descr	ibes the severity of an impact.		
1	Low	Impact affects the quality, use and integrity of the	
		system/component in a way that is barely perceptible.	
2	Medium	Impact alters the quality, use and integrity of the	
		system/component but system/component still continues	
		to function in a moderately modified way and maintains	
		general integrity (some impact on integrity).	
3	High	Impact affects the continued viability of the system/	
		component and the quality, use, integrity and functionality	
		of the system or component is severely impaired and may	
		temporarily cease. High costs of rehabilitation and	
		remediation.	
•	•		

4	Very high	Impact affects the continued viability of the	
		system/component and the quality, use, integrity and	
		functionality of the system or component permanently	
		ceases and is irreversibly impaired. Rehabilitation and	
		remediation often impossible. If possible rehabilitation	
		and remediation often unfeasible due to extremely high	
		costs of rehabilitation and remediation.	
REVER	SIBILITY		
		pact can be successfully reversed upon completion of the	
	ed activity.	pactically revelocal apolitical penetration of the	
1	Completely reversible	The impact is reversible with implementation of minor	
'	Completely foreigned	mitigation measures.	
2	Partly reversible	The impact is partly reversible but more intense mitigation	
_	Tarify fovorollolo	measures are required.	
3	Barely reversible	The impact is unlikely to be reversed even with intense	
	Barely reversible	mitigation measures.	
4	Irreversible	The impact is irreversible and no mitigation measures	
	meversible	exist.	
IRREPI	LACEABLE LOSS OF RESOURC		
		urces will be irreplaceably lost as a result of a proposed	
activity.	sombes the degree to which reso	urces will be irreplaceably lost as a result of a proposed	
1	No loss of resource	The impact will not result in the loss of any resources.	
2	Marginal loss of resource	The impact will result in marginal loss of resources.	
3	Significant loss of resources	The impact will result in significant loss of resources.	
4	Complete loss of resources	The impact is result in a complete loss of all resources.	
CUMUL	ATIVE EFFECT		
This de	scribes the cumulative effect of th	e impacts. A cumulative impact is an effect which in itself	
may no	may not be significant but may become significant if added to other existing or potential impacts		
emanat	emanating from other similar or diverse activities as a result of the project activity in question.		
1	Negligible cumulative impact	The impact would result in negligible to no cumulative	
		effects.	
2	Low cumulative impact	The impact would result in insignificant cumulative	
		effects.	
3	Medium cumulative impact	The impact would result in minor cumulative effects.	
4	High cumulative impact	The impact would result in significant cumulative effects	
SIGNIFICANCE			

Significance is determined through a synthesis of impact characteristics. Significance is an indication of the importance of the impact in terms of both physical extent and time scale, and therefore indicates the level of mitigation required. The calculation of the significance of an impact uses the following formula:

(Extent + probability + reversibility + irreplaceability + duration + cumulative effect) x magnitude/intensity.

The summation of the different criteria will produce a non-weighted value. By multiplying this value with the magnitude/intensity, the resultant value acquires a weighted characteristic which can be measured and assigned a significance rating.

Points	Impact significance rating	Description
6 to 28	Negative low impact	The anticipated impact will have negligible negative
		effects and will require little to no mitigation.
6 to 28	Positive low impact	The anticipated impact will have minor positive effects.
29 to 50	Negative medium impact	The anticipated impact will have moderate negative
		effects and will require moderate mitigation measures.
29 to 50	Positive medium impact	The anticipated impact will have moderate positive
		effects.
51 to 73	Negative high impact	The anticipated impact will have significant effects and
		will require significant mitigation measures to achieve an
		acceptable level of impact.
51 to 73	Positive high impact	The anticipated impact will have significant positive
		effects.
74 to 96	Negative very high impact	The anticipated impact will have highly significant effects
		and are unlikely to be able to be mitigated adequately.
		These impacts could be considered "fatal flaws".
74 to 96	Positive very high impact	The anticipated impact will have highly significant positive

FINDINGS AND RECOMMENDATIONS

The planned development is underlain by the Precambrian carbonate rocks of the Campbell Rand Subgroup (Ghaap Subgroup, Transvaal Supergroup) (Figure 4-5). According to the South African Heritage Resources Information System the Palaeontological Sensitivity of the Campbell Rand Subgroup is moderate (Almond and Pether 2008, SAHRIS website).

It is therefore considered that the proposed Subdivision, Rezoning and Development of Erf 4440, Kuruman, Ga-Segonyana LM, Kuruman Rd, Northern Cape Province is deemed appropriate and feasible and will not lead to detrimental impacts on the palaeontological resources of the area.

Thus, the construction and operation of the facility may be authorised as the whole extent of the development footprint is not considered sensitive in terms of palaeontological resources.

If fossil remains are discovered during any phase of construction, either on the surface or exposed by excavations the ECO/site manager in charge of these developments must be informed immediately. These discoveries ought to be secured (preferably *in situ*) and the ECO/site manager ought to alert SAHRA so that appropriate mitigation (documented and collection) can be undertaken by a professional palaeontologist.

The specialist would need a collection permit from SAHRA. Fossil material must be curated in an approved collection (museum or university) and all fieldwork and reports should meet the minimum standards for palaeontological impact studies developed by SAHRA.

REFERENCES

ALMOND, J.E. and PETHER, J. 2009. SAHRA Palaeotechnical Report: Palaeontological Heritage of the Northern Cape Province. South African Heritage Resources Agency, Pp 1-143.

ALMOND, J.E. 2012. Proposed PV power stations Welcome Wood II and III adjacent to Welcome Wood Substation, near Daniëlskuil, Northern Cape Province. Palaeontological impact assessment: desktop study, 14 pp.

ALMOND, J., PETHER, J, and GROENEWALD, G. 2013. South African National Fossil Sensitivity Map. SAHRA and Council for Geosciences. Schweitzer *et al.* (1995) pp p288.

ALTERMANN, J. & HERBIG 1991. Tidal flats deposits of the Lower Proterozoic Campbell Group along the southwestern margin of the Kaapvaal Craton, Northern Cape province, South Africa. Journal of African Earth Science 13: 415-435.

ALTERMANN, W. & SCHOPF, J.W. 1995. Microfossils from the Neoarchaean Campbell Group, Griqualand West Sequence of the Transvaal Supergroup, and their paleoenvironmental and evolutionary implications. Precambrian Research 75, 65-90.

ALTERMANN, W. & WOTHERSPOON, J. McD. 1995. The carbonates of the Transvaal and Griqualand West sequences of the Kaapvaal craton, with special reference to the Limje Acres limestone deposit. Mineralium Deposita 30, 124-134.

ALTERMANN, W. & HARTZER, F.J. 2006. The Transvaal Supergroup and its precursors. In: Johnson, M.R., Anhaeusser, C.R. & Thomas, R.J. (Eds.) The geology of South Africa, pp. 237-260. Geological Society of South Africa, Marshalltown.

Palaeontological Desktop Assessment- Subdivision, Rezoning and Development of Erf 4440, Kuruman, Ga-Segonyana LM, Kuruman Rd, Northern Cape

BEUKES, N.J. 1980. Stratigraphie en litofasies van die Campbellrand-Subgroep van die Proterofitiese Ghaap-Group, Noord-Kaapland. Transactions of the Geological Society of South Africa 83, 141-170.

BEUKES, N.J. 1983. Palaeoenvironmental setting of iron formations in the depositional basin of the Transvaal Supergroup, South Africa. In: Trendall, A.F. & Morris, R.C. (Eds.) Iron-formation: facts and problems, 131-210. Elsevier, Amsterdam.

BEUKES, N.J. 1986. The Transvaal Sequence in Griqualand West. In: Anhaeusser, C.R. & Maske, S. (Eds.) Mineral deposits of Southern Africa, Volume 1, pp. 819-828. Geological Society of South Africa.

GRADSTEIN, F.M., J.G.OGG, M.D. SCHMITZ & G.M.OGG. (Co-ordinators). 2012. The Geologic Time Scale 2012. Boston, USA: Elsevier, 2 volumes plus chart, 1176 pp.

KENT, L.E. 1980. Part 1: Lithostratigraphy of the Republic of South Africa, South West Africa/Namibia and the Republics of Bophuthatswana, Transkei and Venda. SACS, Council for Geosciences, pp. 535-574.

MACRAE, C. 1999. Life etched in stone. Fossils of South Africa. 305 pp. The Geological Society of South Africa, Johannesburg.

MCCARTHY, T. & RUBIDGE, B. 2005. The story of Earth and life: a southern African perspective on a 4.6-billion-year journey. 334pp. Struik, Cape Town.

SG 2.2 SAHRA APMHOB Guidelines, 2012. Minimum standards for palaeontological components of Heritage Impact Assessment Reports, Pp 1-15.

VISSER, D.J.L. (ed) 1984. Geological Map of South Africa 1:100 000. South African Committee for Stratigraphy, Council for Geoscience, Pretoria.

VISSER, D.J.L. (ed) 1989. *Toeligting: Geologiese kaart (1:100 000)*. *Die Geologie van die Republieke van Suid Afrika, Transkei, Bophuthatswana, Venda, Ciskei en die Koningkryke van Lesotho en Swaziland*. South African Committee for Stratigraphy. Council for Geoscience, Pretoria, Pp 494.

SCHOPF, J.W. 2006. Fossil evidence of Archaean life. Philosophical Transactions of the Royal Society of London B 361, 869-885.

YOUNG, R.B. 1932. The occurrence of stromatolitic or algal limestones in the Campbell Rand Series, Griqualand West. Transactions of the Geological Society of South Africa 53: 29-36.

APPENDIX A

CURRICULUM VITAE

ELIZE BUTLER

PROFESSION: Palaeontologist

YEARS' EXPERIENCE: 26 years in Palaeontology

EDUCATION: B.Sc Botany and Zoology, 1988

University of the Orange Free State

B.Sc (Hons) Zoology, 1991

University of the Orange Free State

Management Course, 1991

University of the Orange Free State

2006-currently

M. Sc. Cum laude (Zoology), 2009

University of the Free State

Dissertation title: The postcranial skeleton of the Early Triassic non-mammalian Cynodont *Galesaurus planiceps*: implications for biology and lifestyle

Registered as a PhD fellow at the Zoology Department of the UFS

2013 to current

Dissertation title: A new gorgonopsian from the uppermost Daptocephalus Assemblage Zone, in the Karoo Basin of South Africa

MEMBERSHIP

EMPLOYMENT HISTORY

Palaeontological Society of South Africa (PSSA)

Part time Laboratory assistant Department of Zoology & Entomology University of the Free State Zoology 1989-1992

Part time laboratory assistant Department of Virology

University of the Free State Zoology 1992

Palaeontological Desktop Assessment- Subdivision, Rezoning and Development of Erf 4440, Kuruman, Ga-Segonyana LM, Kuruman Rd, Northern Cape

12 June 2020

Research Assistant National Museum, Bloemfontein 1993 – 1997

Principal Research Assistant and Collection Manager

National Museum, Bloemfontein 1998–currently

TECHNICAL REPORTS

- Butler, E. 2014. Palaeontological Impact Assessment of the proposed development of private dwellings on portion 5 of farm 304 Matjesfontein Keurboomstrand, Knysna District, Western Cape Province. Bloemfontein.
- 2. Butler, E. 2014. Palaeontological Impact Assessment for the proposed upgrade of existing water supply infrastructure at Noupoort, Northern Cape Province. 2014. Bloemfontein.
- Butler, E. 2015. Palaeontological impact assessment of the proposed consolidation, redivision and development of 250 serviced erven in Nieu-Bethesda, Camdeboo local municipality, Eastern Cape. Bloemfontein.
- 4. Butler, E. 2015. Palaeontological impact assessment of the proposed mixed land developments at Rooikraal 454, Vrede, Free State. Bloemfontein.
- 5. Butler, E. 2015. Palaeontological exemption report of the proposed truck stop development at Palmiet 585, Vrede, Free State. Bloemfontein.
- Butler, E. 2015. Palaeontological impact assessment of the proposed Orange Grove 3500
 residential development, Buffalo City Metropolitan Municipality East London, Eastern
 Cape. Bloemfontein.
- 7. Butler, E. 2015. Palaeontological Impact Assessment of the proposed Gonubie residential development, Buffalo City Metropolitan Municipality East London, Eastern Cape Province. Bloemfontein.
- 8. Butler, E. 2015. Palaeontological Impact Assessment of the proposed Ficksburg raw water pipeline. Bloemfontein.
- Butler, E. 2015. Palaeontological Heritage Impact Assessment report on the establishment of the 65 mw Majuba Solar Photovoltaic facility and associated infrastructure on portion 1, 2 and 6 of the farm Witkoppies 81 HS, Mpumalanga Province. Bloemfontein.
- 10. Butler, E. 2015. Palaeontological Impact Assessment of the proposed township establishment on the remainder of portion 6 and 7 of the farm Sunnyside 2620, Bloemfontein, Mangaung metropolitan municipality, Free State, Bloemfontein.
- 11. Butler, E. 2015. Palaeontological Impact Assessment of the proposed Woodhouse 1 photovoltaic solar energy facilities and associated infrastructure on the farm Woodhouse729, near Vryburg, North West Province. Bloemfontein.
- 12. Butler, E. 2015. Palaeontological Impact Assessment of the proposed Woodhouse 2 photovoltaic solar energy facilities and associated infrastructure on the farm Woodhouse 729, near Vryburg, North West Province. Bloemfontein.

Palaeontological Desktop Assessment- Subdivision, Rezoning and Development of Erf 4440, Kuruman, Ga-Segonyana LM, Kuruman Rd, Northern Cape

- 13. Butler, E. 2015. Palaeontological Impact Assessment of the proposed Orkney solar energy farm and associated infrastructure on the remaining extent of Portions 7 and 21 of the farm Wolvehuis 114, near Orkney, North West Province. Bloemfontein.
- 14. Butler, E. 2015. Palaeontological Impact Assessment of the proposed Spectra foods broiler houses and abattoir on the farm Maiden Manor 170 and Ashby Manor 171, Lukhanji Municipality, Queenstown, Eastern Cape Province. Bloemfontein.
- 15. Butler, E. 2016. Palaeontological Impact Assessment of the proposed construction of the 150 MW Noupoort concentrated solar power facility and associated infrastructure on portion 1 and 4 of the farm Carolus Poort 167 and the remainder of Farm 207, near Noupoort, Northern Cape. Prepared for Savannah Environmental. Bloemfontein.
- 16. Butler, E. 2016. Palaeontological Impact Assessment of the proposed Woodhouse 1 Photovoltaic Solar Energy facility and associated infrastructure on the farm Woodhouse 729, near Vryburg, North West Province. Bloemfontein.
- 17. Butler, E. 2016. Palaeontological Impact Assessment of the proposed Woodhouse 2 Photovoltaic Solar Energy facility and associated infrastructure on the farm Woodhouse 729, near Vryburg, North West Province. Bloemfontein.
- 18. Butler, E. 2016. Proposed 132kV overhead power line and switchyard station for the authorised Solis Power 1 CSP project near Upington, Northern Cape. Bloemfontein.
- 19. Butler, E. 2016. Palaeontological Impact Assessment of the proposed Senqu Pedestrian Bridges in Ward 5 of Senqu Local Municipality, Eastern Cape Province. Bloemfontein.
- 20. Butler, E. 2016. Recommendation from further Palaeontological Studies: Proposed Construction of the Modderfontein Filling Station on Erf 28 Portion 30, Founders Hill, City Of Johannesburg, Gauteng Province. Bloemfontein.
- 21. Butler, E. 2016. Recommendation from further Palaeontological Studies: Proposed Construction of the Modikwa Filling Station on a Portion of Portion 2 of Mooihoek 255 Kt, Greater Tubatse Local Municipality, Limpopo Province. Bloemfontein.
- 22. Butler, E. 2016. Recommendation from further Palaeontological Studies: Proposed Construction of the Heidedal filling station on Erf 16603, Heidedal Extension 24, Mangaung Local Municipality, Bloemfontein, Free State Province. Bloemfontein.
- 23. Butler, E. 2016. Recommended Exemption from further Palaeontological studies: Proposed Construction of the Gunstfontein Switching Station, 132kv Overhead Power Line (Single Or Double Circuit) and ancillary infrastructure for the Gunstfontein Wind Farm Near Sutherland, Northern Cape Province. Savannaha South Africa. Bloemfontein.
- 24. Butler, E. 2016. Palaeontological Impact Assessment of the proposed Galla Hills Quarry on the remainder of the farm Roode Krantz 203, in the Lukhanji Municipality, division of Queenstown, Eastern Cape Province. Bloemfontein.
- 25. Butler, E. 2016. Chris Hani District Municipality Cluster 9 water backlog project phases 3a and 3b: Palaeontology inspection at Tsomo WTW. Bloemfontein.

- 26. Butler, E. 2016. Palaeontological Impact Assessment of the proposed construction of the 150 MW Noupoort concentrated solar power facility and associated infrastructure on portion 1 and 4 of the farm Carolus Poort 167 and the remainder of Farm 207, near Noupoort, Northern Cape. Savannaha South Africa. Bloemfontein.
- 27. Butler, E. 2016. Palaeontological Impact Assessment of the proposed upgrading of the main road MR450 (R335) from the Motherwell to Addo within the Nelson Mandela Bay Municipality and Sunday's river valley Local Municipality, Eastern Cape Province. Bloemfontein.
- 28. Butler, E. 2016. Palaeontological Impact Assessment construction of the proposed Metals Industrial Cluster and associated infrastructure near Kuruman, Northern Cape Province. Savannaha South Africa, Bloemfontein.
- 29. Butler, E. 2016. Palaeontological Impact Assessment for the proposed construction of up to a 132kv power line and associated infrastructure for the proposed Kalkaar Solar Thermal Power Plant near Kimberley, Free State and Northern Cape Provinces. PGS Heritage. Bloemfontein.
- 30. Butler, E. 2016. Palaeontological Impact Assessment of the proposed development of two burrow pits (DR02625 and DR02614) in the Enoch Mgijima Municipality, Chris Hani District, Eastern Cape.
- 31. Butler, E. 2016. Ezibeleni waste Buy-Back Centre (near Queenstown), Enoch Mgijima Local Municipality, Eastern Cape. Bloemfontein.
- 32. Butler, E. 2016. Palaeontological Impact Assessment for the proposed construction of two 5 Mw Solar Photovoltaic Power Plants on Farm Wildebeestkuil 59 and Farm Leeuwbosch 44, Leeudoringstad, North West Province. Bloemfontein.
- 33. Butler, E. 2016. Palaeontological Impact Assessment for the proposed development of four Leeuwberg Wind farms and basic assessments for the associated grid connection near Loeriesfontein, Northern Cape Province. Bloemfontein.
- 34. Butler, E. 2016. Palaeontological impact assessment for the proposed Aggeneys south prospecting right project, Northern Cape Province. Bloemfontein.
- 35. Butler, E. 2016. Palaeontological impact assessment of the proposed Motuoane Ladysmith Exploration right application, Kwazulu Natal. Bloemfontein.
- 36. Butler, E. 2016. Palaeontological impact assessment for the proposed construction of two 5 MW solar photovoltaic power plants on farm Wildebeestkuil 59 and farm Leeuwbosch 44, Leeudoringstad, North West Province. Bloemfontein.
- 37. Butler, E. 2016: Palaeontological desktop assessment of the establishment of the proposed residential and mixed use development on the remainder of portion 7 and portion 898 of the farm Knopjeslaagte 385 Ir, located near Centurion within the Tshwane Metropolitan Municipality of Gauteng Province. Bloemfontein.

- 38. Butler, E. 2017. Palaeontological impact assessment for the proposed development of a new cemetery, near Kathu, Gamagara local municipality and John Taolo Gaetsewe district municipality, Northern Cape. Bloemfontein.
- 39. Butler, E. 2017. Palaeontological Impact Assessment Of The Proposed Development Of The New Open Cast Mining Operations On The Remaining Portions Of 6, 7, 8 And 10 Of The Farm Kwaggafontein 8 In The Carolina Magisterial District, Mpumalanga Province. Bloemfontein.
- 40. Butler, E. 2017. Palaeontological Desktop Assessment for the Proposed Development of a Wastewater Treatment Works at Lanseria, Gauteng Province. Bloemfontein.
- 41. Butler, E. 2017. Palaeontological Scoping Report for the Proposed Construction of a Warehouse and Associated Infrastructure at Perseverance in Port Elizabeth, Eastern Cape Province.
- 42. Butler, E. 2017. Palaeontological Desktop Assessment for the Proposed Establishment of a Diesel Farm and a Haul Road for the Tshipi Borwa mine Near Hotazel, In the John Taolo Gaetsewe District Municipality in the Northern Cape Province. Bloemfontein.
- 43. Butler, E. 2017. Palaeontological Desktop Assessment for the Proposed Changes to Operations at the UMK Mine near Hotazel, In the John Taolo Gaetsewe District Municipality in the Northern Cape Province. Bloemfontein.
- 44. Butler, E. 2017. Palaeontological Impact Assessment for the Development of the Proposed Ventersburg Project-An Underground Mining Operation near Ventersburg and Henneman, Free State Province. Bloemfontein.
- 45. Butler, E. 2017. Palaeontological desktop assessment of the proposed development of a 3000 MW combined cycle gas turbine (CCGT) in Richards Bay, Kwazulu-Natal. Bloemfontein.
- 46. Butler, E. 2017. Palaeontological Impact Assessment for the Development of the Proposed Revalidation of the lapsed General Plans for Elliotdale, Mbhashe Local Municipality. Bloemfontein.
- 47. Butler, E. 2017. Palaeontological assessment of the proposed development of a 3000 MW Combined Cycle Gas Turbine (CCGT) in Richards Bay, Kwazulu-Natal. Bloemfontein.
- 48. Butler, E. 2017. Palaeontological Impact Assessment of the proposed development of the new open cast mining operations on the remaining portions of 6, 7, 8 and 10 of the farm Kwaggafontein 8 10 in the Albert Luthuli Local Municipality, Gert Sibande District Municipality, Mpumalanga Province. Bloemfontein.
- 49. Butler, E. 2017. Palaeontological Impact Assessment of the proposed mining of the farm Zandvoort 10 in the Albert Luthuli Local Municipality, Gert Sibande District Municipality, Mpumalanga Province. Bloemfontein.
- 50. Butler, E. 2017. Palaeontological Desktop Assessment for the proposed Lanseria outfall sewer pipeline in Johannesburg, Gauteng Province. Bloemfontein.

- 51. Butler, E. 2017. Palaeontological Desktop Assessment of the proposed development of open pit mining at Pit 36W (New Pit) and 62E (Dishaba) Amandelbult Mine Complex, Thabazimbi, Limpopo Province. Bloemfontein.
- 52. Butler, E. 2017. Palaeontological impact assessment of the proposed development of the sport precinct and associated infrastructure at Merrifield Preparatory school and college, Amathole Municipality, East London. PGS Heritage. Bloemfontein.
- 53. Butler, E. 2017. Palaeontological impact assessment of the proposed construction of the Lehae training and fire station, Lenasia, Gauteng Province. Bloemfontein.
- 54. Butler, E. 2017. Palaeontological Desktop Assessment of the proposed development of the new open cast mining operations of the Impunzi mine in the Mpumalanga Province. Bloemfontein.
- 55. Butler, E. 2017. Palaeontological Desktop Assessment of the construction of the proposed Viljoenskroon Munic 132 KV line, Vierfontein substation and related projects. Bloemfontein.
- 56. Butler, E. 2017. Palaeontological Desktop Assessment of the proposed rehabilitation of 5 ownerless asbestos mines. Bloemfontein.
- 57. Butler, E. 2017. Palaeontological Desktop Assessment of the proposed development of the Lephalale coal and power project, Lephalale, Limpopo Province, Republic of South Africa. Bloemfontein.
- 58. Butler, E. 2017. Palaeontological Impact Assessment of the proposed construction of a 132KV powerline from the Tweespruit distribution substation (in the Mantsopa local municipality) to the Driedorp rural substation (within the Naledi local municipality), Free State province. Bloemfontein.
- 59. Butler, E. 2017. Palaeontological Desktop Assessment of the proposed development of the new coal-fired power plant and associated infrastructure near Makhado, Limpopo Province. Bloemfontein.
- 60. Butler, E. 2017. Palaeontological Impact Assessment of the proposed construction of a Photovoltaic Solar Power station near Collett substation, Middelburg, Eastern Cape. Bloemfontein.
- 61. Butler, E. 2017. Palaeontological Impact Assessment for the proposed township establishment of 2000 residential sites with supporting amenities on a portion of farm 826 in Botshabelo West, Mangaung Metro, Free State Province. Bloemfontein.
- 62. Butler, E. 2017. Palaeontological Desktop Assessment for the proposed prospecting right project without bulk sampling, in the Koa Valley, Northern Cape Province. Bloemfontein.
- 63. Butler, E. 2017. Palaeontological Desktop Assessment for the proposed Aroams prospecting right project, without bulk sampling, near Aggeneys, Northern Cape Province. Bloemfontein.
- 64. Butler, E. 2017. Palaeontological Impact Assessment of the proposed Belvior aggregate quarry II on portion 7 of the farm Maidenhead 169, Enoch Mgijima Municipality, division of Queenstown, Eastern Cape. Bloemfontein.

- 65. Butler, E. 2017. PIA site visit and report of the proposed Galla Hills Quarry on the remainder of the farm Roode Krantz 203, in the Lukhanji Municipality, division of Queenstown, Eastern Cape Province. Bloemfontein.
- 66. Butler, E. 2017. Palaeontological Impact Assessment of the proposed construction of Tina Falls Hydropower and associated power lines near Cumbu, Mthlontlo Local Municipality, Eastern Cape. Bloemfontein.
- 67. Butler, E. 2017. Palaeontological Desktop Assessment of the proposed construction of the Mangaung Gariep Water Augmentation Project. Bloemfontein.
- 68. Butler, E. 2017. Palaeontological Impact Assessment of the proposed Belvoir aggregate quarry II on portion 7 of the farm Maidenhead 169, Enoch Mgijima Municipality, division of Queenstown, Eastern Cape. Bloemfontein.
- 69. Butler, E. 2017. Palaeontological Impact Assessment of the proposed construction of the Melkspruit-Rouxville 132KV Power line. Bloemfontein.
- 70. Butler, E. 2017 Palaeontological Desktop Assessment of the proposed development of a railway siding on a portion of portion 41 of the farm Rustfontein 109 is, Govan Mbeki local municipality, Gert Sibande district municipality, Mpumalanga Province. Bloemfontein.
- 71. Butler, E. 2017. Palaeontological Impact Assessment of the proposed consolidation of the proposed Ilima Colliery in the Albert Luthuli local municipality, Gert Sibande District Municipality, Mpumalanga Province. Bloemfontein.
- 72. Butler, E. 2017. Palaeontological Desktop Assessment of the proposed extension of the Kareerand Tailings Storage Facility, associated borrow pits as well as a storm water drainage channel in the Vaal River near Stilfontein, North West Province. Bloemfontein.
- 73. Butler, E. 2017. Palaeontological Desktop Assessment of the proposed construction of a filling station and associated facilities on the Erf 6279, district municipality of John Taolo Gaetsewe District, Ga-Segonyana Local Municipality Northern Cape. Bloemfontein.
- 74. Butler, E. 2017. Palaeontological Desktop Assessment of the proposed of the Lephalale Coal and Power Project, Lephalale, Limpopo Province, Republic of South Africa. Bloemfontein.
- 75. Butler, E. 2017. Palaeontological Desktop Assessment of the proposed Overvaal Trust PV Facility, Buffelspoort, North West Province. Bloemfontein.
- 76. Butler, E. 2017. Palaeontological Impact Assessment of the proposed development of the H2 Energy Power Station and associated infrastructure on Portions 21; 22 And 23 of the farm Hartebeestspruit in the Thembisile Hani Local Municipality, Nkangala District near Kwamhlanga, Mpumalanga Province. Bloemfontein.
- 77. Butler, E. 2017. Palaeontological Impact Assessment of the proposed upgrade of the Sandriver Canal and Klippan Pump station in Welkom, Free State Province. Bloemfontein.
- 78. Butler, E. 2017. Palaeontological Impact Assessment of the proposed upgrade of the 132kv and 11kv power line into a dual circuit above ground power line feeding into the Urania substation in Welkom, Free State Province. Bloemfontein.

- 79. Butler, E. 2017. Palaeontological Desktop Assessment of the proposed Swaziland-Mozambique border patrol road and Mozambique barrier structure. Bloemfontein.
- 80. Butler, E. 2017. Palaeontological Impact Assessment of the proposed diamonds alluvial & diamonds general prospecting right application near Christiana on the remaining extent of portion 1 of the farm Kaffraria 314, registration division HO, North West Province. Bloemfontein.
- 81. Butler, E. 2017. Palaeontological Desktop Assessment for the proposed development of Wastewater Treatment Works on Hartebeesfontein, near Panbult, Mpumalanga. Bloemfontein.
- 82. Butler, E. 2017. Palaeontological Desktop Assessment for the proposed development of Wastewater Treatment Works on Rustplaas near Piet Retief, Mpumalanga. Bloemfontein.
- 83. Butler, E. 2018. Palaeontological Impact Assessment for the Proposed Landfill Site in Luckhoff, Letsemeng Local Municipality, Xhariep District, Free State. Bloemfontein.
- 84. Butler, E. 2018. Palaeontological Impact Assessment of the proposed development of the new Mutsho coal-fired power plant and associated infrastructure near Makhado, Limpopo Province. Bloemfontein.
- 85. Butler, E. 2018. Palaeontological Impact Assessment of the authorisation and amendment processes for Manangu mine near Delmas, Victor Khanye local municipality, Mpumalanga. Bloemfontein.
- 86. Butler, E. 2018. Palaeontological Desktop Assessment for the proposed Mashishing township establishment in Mashishing (Lydenburg), Mpumalanga Province. Bloemfontein.
- 87. Butler, E. 2018. Palaeontological Desktop Assessment for the Proposed Mlonzi Estate Development near Lusikisiki, Ngquza Hill Local Municipality, Eastern Cape. Bloemfontein.
- 88. Butler, E. 2018. Palaeontological Phase 1 Assessment of the proposed Swaziland-Mozambique border patrol road and Mozambique barrier structure. Bloemfontein.
- 89. Butler, E. 2018. Palaeontological Desktop Assessment for the proposed electricity expansion project and Sekgame Switching Station at the Sishen Mine, Northern Cape Province. Bloemfontein.
- 90. Butler, E. 2018. Palaeontological field assessment of the proposed construction of the Zonnebloem Switching Station (132/22kV) and two loop-in loop-out power lines (132kV) in the Mpumalanga Province. Bloemfontein.
- 91. Butler, E. 2018. Palaeontological Field Assessment for the proposed re-alignment and decommissioning of the Firham-Platrand 88kv Powerline, near Standerton, Lekwa Local Municipality, Mpumalanga province. Bloemfontein.
- 92. Butler, E. 2018. Palaeontological Desktop Assessment of the proposed Villa Rosa development In the Buffalo City Metropolitan Municipality, East London. Bloemfontein.
- 93. Butler, E. 2018. Palaeontological field Assessment of the proposed Villa Rosa development In the Buffalo City Metropolitan Municipality, East London. Bloemfontein.

- 94. Butler, E. 2018. Palaeontological desktop assessment of the proposed Mookodi Mahikeng 400kV line, North West Province. Bloemfontein.
- 95. Butler, E. 2018. Palaeontological Desktop Assessment for the proposed Thornhill Housing Project, Ndlambe Municipality, Port Alfred, Eastern Cape Province. Bloemfontein.
- 96. Butler, E. 2018. Palaeontological desktop assessment of the proposed housing development on portion 237 of farm Hartebeestpoort 328. Bloemfontein.
- 97. Butler, E. 2018. Palaeontological desktop assessment of the proposed New Age Chicken layer facility located on holding 75 Endicott near Springs in Gauteng. Bloemfontein.
- 98. Butler, E. 2018 Palaeontological Desktop Assessment for the development of the proposed Leslie 1 Mining Project near Leandra, Mpumalanga Province. Bloemfontein.
- 99. Butler, E. 2018. Palaeontological field assessment of the proposed development of the Wildealskloof mixed use development near Bloemfontein, Free State Province. Bloemfontein.
- 100. Butler, E. 2018. Palaeontological Field Assessment of the proposed Megamor Extension, East London. Bloemfontein
- 101. Butler, E. 2018. Palaeontological Impact Assessment of the proposed diamonds Alluvial & Diamonds General Prospecting Right Application near Christiana on the Remaining Extent of Portion 1 of the Farm Kaffraria 314, Registration Division HO, North West Province. Bloemfontein.
- 102. Butler, E. 2018. Palaeontological Impact Assessment of the proposed construction of a new 11kV (1.3km) Power Line to supply electricity to a cell tower on farm 215 near Delportshoop in the Northern Cape. Bloemfontein.
- 103. Butler, E. 2018. Palaeontological Field Assessment of the proposed construction of a new 22 kV single wood pole structure power line to the proposed MTN tower, near Britstown, Northern Cape Province. Bloemfontein.
- 104. Butler, E. 2018. Palaeontological Exemption Letter for the proposed reclamation and reprocessing of the City Deep Dumps in Johannesburg, Gauteng Province. Bloemfontein.
- 105. Butler, E. 2018. Palaeontological Exemption letter for the proposed reclamation and reprocessing of the City Deep Dumps and Rooikraal Tailings Facility in Johannesburg, Gauteng Province. Bloemfontein.
- 106. Butler, E. 2018. Proposed Kalabasfontein Mine Extension project, near Bethal, Govan Mbeki District Municipality, Mpumalanga. Bloemfontein.
- 107. Butler, E. 2018. Palaeontological Desktop Assessment for the development of the proposed Leslie 1 Mining Project near Leandra, Mpumalanga Province. Bloemfontein.
- 108. Butler, E. 2018. Palaeontological Desktop Assessment of the proposed Mookodi Mahikeng 400kV Line, North West Province. Bloemfontein.
- 109. Butler, E. 2018. Environmental Impact Assessment (EIA) for the Proposed 325mw Rondekop Wind Energy Facility between Matjiesfontein And Sutherland In The Northern Cape Province.

- 110. Butler, E. 2018. Palaeontological Impact Assessment of the proposed construction of the Tooverberg Wind Energy Facility, and associated grid connection near Touws River in the Western Cape Province. Bloemfontein.
- 111. Butler, E. 2018. Palaeontological impact assessment of the proposed Kalabasfontein Mining Right Application, near Bethal, Mpumalanga.
- 112. E. Butler. 2019. Palaeontological Desktop Assessment of the proposed Westrand Strengthening Project Phase II.
- 113. E. Butler. 2019. Palaeontological Field Assessment for the proposed Sirius 3 Photovoltaic Solar Energy Facility near Upington, Northern Cape Province
- 114. E. Butler. 2019. Palaeontological Field Assessment for the proposed Sirius 4 Photovoltaic Solar Energy Facility near Upington, Northern Cape Province
- 115. E. Butler. 2019. Palaeontological Field Assessement for Heuningspruit PV 1 Solar Energy Facility near Koppies, Ngwathe Local Municipality, Free State Province.
- 116. E. Butler. 2019. Palaeontological Field Assessment for the Moeding Solar Grid Connection, North West Province.
- 117. E. Butler. 2019. Recommended Exemption from further Palaeontological studies for the Proposed Agricultural Development on Farms 1763, 2372 And 2363, Kakamas South Settlement, Kai! Garib Municipality, Mgcawu District Municipality, Northern Cape Province.
- 118. E. Butler. 2019. Recommended Exemption from further Palaeontological studies: of Proposed Agricultural Development, Plot 1178, Kakamas South Settlement, Kai! Garib Municipality
- 119. E. Butler. 2019. Palaeontological Desktop Assessment for the Proposed Waste Rock Dump Project at Tshipi Borwa Mine, near Hotazel, Northern Cape Province:
- 120. E. Butler. 2019. Palaeontological Exemption Letter for the proposed DMS Upgrade Project at the Sishen Mine, Gamagara Local Municipality, Northern Cape Province
- 121. E. Butler. 2019. Palaeontological Desktop Assessment of the proposed Integrated Environmental Authorisation process for the proposed Der Brochen Amendment project, near Groblershoop, Limpopo
- 122. E. Butler. 2019. Palaeontological Desktop Assessment of the proposed updated Environmental Management Programme (EMPr) for the Assmang (Pty) Ltd Black Rock Mining Operations, Hotazel, Northern Cape
- 123. E. Butler. 2019. Palaeontological Desktop Assessment of the proposed Kriel Power Station Lime Plant Upgrade, Mpumalanga Province
- 124. E. Butler. 2019. Palaeontological Impact Assessment for the proposed Kangala Extension Project Near Delmas, Mpumalanga Province.
- 125. E. Butler. 2019. Palaeontological Desktop Assessment for the proposed construction of an iron/steel smelter at the Botshabelo Industrial area within the Mangaung Metropolitan Municipality, Free State Province.

- 126. E. Butler. 2019. Recommended Exemption from further Palaeontological studies for the proposed agricultural development on farms 1763, 2372 and 2363, Kakamas South settlement, Kai! Garib Municipality, Mgcawu District Municipality, Northern Cape Province.
- 127. E. Butler. 2019. Recommended Exemption from further Palaeontological Studies for Proposed formalisation of Gamakor and Noodkamp low cost Housing Development, Keimoes, Gordonia Rd, Kai !Garib Local Municipality, ZF Mgcawu District Municipality, Northern Cape Province.
- 128. E. Butler. 2019. Recommended Exemption from further Palaeontological Studies for proposed formalisation of Blaauwskop Low Cost Housing Development, Kenhardt Road, Kai !Garib Local Municipality, ZF Mgcawu District Municipality, Northern Cape Province.
- 129. E. Butler. 2019. Palaeontological Desktop Assessment of the proposed mining permit application for the removal of diamonds alluvial and diamonds kimberlite near Windsorton on a certain portion of Farm Zoelen's Laagte 158, Registration Division: Barkly Wes, Northern Cape Province.
- 130. E. Butler. 2019. Palaeontological Desktop Assessment of the proposed Vedanta Housing Development, Pella Mission 39, Khâi-Ma Local Municipality, Namakwa District Municipality, Northern Cape.
- 131. E. Butler. 2019. Palaeontological Desktop Assessment for The Proposed 920 Kwp Groenheuwel Solar Plant Near Augrabies, Northern Cape Province
- 132. E. Butler. 2019. Palaeontological Desktop Assessment for the establishment of a Super Fines Storage Facility at Amandelbult Mine, Near Thabazimbi, Limpopo Province
- 133. E. Butler. 2019. Palaeontological Impact Assessment for the proposed Sace Lifex Project, Near Emalahleni, Mpumalanga Province
- 134. E. Butler. 2019. Palaeontological Desktop Assessment for the proposed Rehau Fort Jackson Warehouse Extension, East London
- 135. E. Butler. 2019. Palaeontological Desktop Assessment for the proposed Environmental Authorisation Amendment for moving 3 Km Of the Merensky-Kameni 132KV Powerline
- 136. E. Butler. 2019. Palaeontological Impact Assessment for the proposed Umsobomvu Solar PV Energy Facilities, Northern and Eastern Cape
- 137. E. Butler. 2019. Palaeontological Desktop Assessment for six proposed Black Mountain Mining Prospecting Right Applications, without Bulk Sampling, in the Northern Cape.
- 138. E. Butler. 2019. Palaeontological field Assessment of the Filling Station (Rietvlei Extension 6) on the Remaining Portion of Portion 1 of the Farm Witkoppies 393JR east of the Rietvleidam Nature Reserve, City of Tshwane, Gauteng
- 139. E. Butler. 2019. Palaeontological Desktop Assessment Of The Proposed Upgrade Of The Vaal Gamagara Regional Water Supply Scheme: Phase 2 And Groundwater Abstraction
- 140. E. Butler. 2019. Palaeontological Desktop Assessment Of The Expansion Of The Jan Kempdorp Cemetry On Portion 43 Of Farm Guldenskat 36-Hn, Northern Cape Province

- 141. E. Butler. 2019. Palaeontological Desktop Assessment of the Proposed Residential Development On Portion 42 Of Farm Geldunskat No 36 In Jan Kempdorp, Phokwane Local Municipality, Northern Cape Province
- 142. E. Butler. 2019. Palaeontological Impact Assessment of the proposed new Township Development, Lethabo Park, on Remainder of Farm Roodepan No 70, Erf 17725 And Erf 15089, Roodepan Kimberley, Sol Plaatjies Local Municipality, Frances Baard District Municipality, Northern Cape
- 143. E. Butler. 2019. Palaeontological Protocol for Finds for the proposed 16m WH Battery Storage System in Steinkopf, Northern Cape Province
- 144. E. Butler. 2019. Palaeontological Exemption Letter of the proposed 4.5WH Battery Storage System near Midway-Pofadder, Northern Cape Province
- 145. E. Butler. 2019. Palaeontological Exemption Letter of the proposed 2.5ml Process Water Reservoir at Gloria Mine, Black Rock, Hotazel, Northern Cape
- 146. E. Butler. 2019. Palaeontological Desktop Assessment for the Establishment of a Super Fines Storage Facility at Gloria Mine, Black Rock Mine Operations, Hotazel, Northern Cape:
- 147. E. Butler. 2019. Palaeontological Desktop Assessment for the Proposed New Railway Bridge, and Rail Line Between Hotazel And The Gloria Mine, Northern Cape Province
- 148. E. Butler. 2019. Palaeontological Exemption Letter Of The Proposed Mixed Use Commercial Development On Portion 17 Of Farm Boegoeberg Settlement Number 48, !Kheis Local Municipality In The Northern Cape Province
- 149. E. Butler. 2019. Palaeontological Desktop Assessment Of The Proposed Diamond Mining Permit Application Near Kimberley, Sol Plaatjies Municipality, Northern Cape Province
- 150. E. Butler. 2019. Palaeontological Desktop Assessment of the Proposed Diamonds (Alluvial, General & In Kimberlite) Prospecting Right Application near Postmasburg, Registration Division; Hay, Northern Cape Province
- 151. E. Butler. 2019. Palaeontological Desktop Assessment of the proposed diamonds (alluvial, general & in kimberlite) prospecting right application near Kimberley, Northern Cape Province.
- 152. E. Butler. 2019. Palaeontological Phaze 1 Impact Assessment of the proposed upgrade of the Vaal Gamagara regional water supply scheme: Phase 2 and groundwater abstraction
- 153. E. Butler. 2019. Palaeontological Desktop Assessment of the proposed seepage interception drains at Duvha Power Station, Emalahleni Municipality, Mpumalanga Province
- 154. E. Butler. 2019. Palaeontological Desktop Assessment letter for the Proposed PV Solar Facility at the Heineken Sedibeng Brewery, near Vereeniging, Gauteng.
- 155. E. Butler. 2019. Palaeontological Phase 1 Assessment letter for the Proposed PV Solar Facility at the Heineken Sedibeng Brewery, near Vereeniging, Gauteng.

- 156. E. Butler. 2019. Palaeontological field Assessment for the Proposed Upgrade of the Kolomela Mining Operations, Tsantsabane Local Municipality, Siyanda District Municipality, Northern Cape Province, Northern Cape
- 157. E. Butler. 2019. Palaeontological Desktop Assessment of the proposed feldspar prospecting rights and mining application on portion 4 and 5 of the farm Rozynen 104, Kakamas South, Kai! Garib Municipality, Zf Mgcawu District Municipality, Northern Cape
- 158. E. Butler. 2019. Palaeontological Phase 1 Field Assessment of the proposed Summerpride Residential Development and Associated Infrastructure on Erf 107, Buffalo City Municipality, East London.
- 159. E. Butler. 2019. Palaeontological Desktop Impact Assessment for the proposed recommission of the Old Balgray Colliery near Dundee, Kwazulu Natal.
- 160. E. Butler. 2019. Palaeontological Phase 1 Impact Assessment for the Proposed Re-Commission of the Old Balgray Colliery near Dundee, Kwazulu Nata.
- 161. E. Butler. 2019. Palaeontological Desktop Assessment for the Proposed Environmental Authorisation and Amendment Processes for Elandsfontein Colliery.
- 162. E. Butler. 2019. Palaeontological Impact Assessment and Protocol for Finds of a Proposed New Quarry on Portion 9 (of 6) of the farm Mimosa Glen 885, Bloemfontein, Free State Province
- 163. E. Butler. 2019. Palaeontological Impact Assessment and Protocol for Finds of a proposed development on Portion 9 and 10 of the Farm Mimosa Glen 885, Bloemfontein, Free State Province
- 164. E. Butler. 2019. Palaeontological Exemption Letter for the proposed residential development on the Remainder of Portion 1 of the Farm Strathearn 2154 in the Magisterial District of Bloemfontein, Free State
- 165. E. Butler. 2019. Palaeontological Field Assessment for the Proposed Nigel Gas Transmission Pipeline Project in the Nigel Area of the Ekurhuleni Metropolitan Municipality, Gauteng Province
- 166. E. Butler. 2019. Palaeontological Desktop Assessment for five Proposed Black Mountain Mining Prospecting Right Applications, Without Bulk Sampling, in the Northern Cape.
- 167. E. Butler. 2019. Palaeontological Desktop Assessment for the Proposed Environmental Authorisation and an Integrated Water Use Licence Application for the Reclamation of the Marievale Tailings Storage Facilities, Ekurhuleni Metropolitan Municipality - Gauteng Province.
- 168. E. Butler. 2019. Palaeontological Impact Assessment for the Proposed Sace Lifex Project, near Emalahleni, Mpumalanga Province.
- 169. E. Butler. 2019. Palaeontological Desktop Assessment for the proposed Golfview Colliery near Ermelo, Msukaligwa Local Municipality, Mpumalanga Province

- 170. E. Butler. 2019. Palaeontological Desktop Assessment for the Proposed Kangra Maquasa Block C Mining development near Piet Retief, in the Mkhondo Local Municipality within the Gert Sibande District Municipality
- 171. E. Butler. 2019. Palaeontological Desktop Assessment for the Proposed Amendment of the Kusipongo Underground and Opencast Coal Mine in Support of an Environmental Authorization and Waste Management License Application.